Department of Community Services



Land Use Planning Division

MEMO

TO: Alan Rappleyea, Land Use Hearing Officer

FROM: Carol Johnson, Planning Director

SUBJECT: T2-2021-14981 Appeal

DATE: August 12, 2022

The purpose of this memo is to provide potential conditions of approval should the Hearing Officer find that the criteria required to grant approval of a dwelling customarily provided in conjunction with a farm use on not high-value soils, a significant environmental concern for wildlife permit, and an erosion and sediment control permit; and affirm an exemption from the geologic hazards permit requirements.

CONDITIONS OF APPROVAL

The conditions listed below are necessary to ensure that approval criteria for this land use permit are satisfied. Where a condition relates to a specific approval criterion, the code citation for that criterion follows in parenthesis. Approval of this land use permit is based on the submitted written narrative(s) and plan(s). No work shall occur under this permit other than that which is specified within these documents. It shall be the responsibility of the property owner(s) to comply with these documents and the limitations of approval described herein.

- 1. Permit Expiration This land use permit shall expire as follows:
 - a. Within two (2) years of the date of the final decision when construction has not commenced. [MCC 39.1185(B)]
 - i. For the purposes of 1.a, commencement of construction shall mean actual construction of the foundation or frame of the approved structure. For utilities and developments without a frame or foundation, commencement of construction shall mean actual construction of support structures for an approved above ground utility or development or actual excavation of trenches for an approved underground utility or development. For roads,

- commencement of construction shall mean actual grading of the roadway.
- ii. For purposes of Condition 1.a, notification of commencement of construction will be given to Multnomah County Land Use Planning Division a minimum of seven (7) days prior to date of commencement. Work may commence once notice is completed. Commencement of construction shall mean actual construction of the foundation or frame of the approved structure.
- b. Within four (4) years of the date of commencement of construction when the structure has not been completed. [MCC 39.1185(B)]
 - i. For the purposes of 1.b. completion of the structure shall mean completion of the exterior surface(s) of the structure and compliance with all conditions of approval in the land use approval.

Note: The property owner may request to extend the timeframe within which this permit is valid, as provided under MCC 39.1195, as applicable. The request for a permit extension must be submitted prior to the expiration of the approval period.

- 2. Prior to land use sign-off for building plan check, the property owners or their representative shall:
 - a. Record pages 1 through and Exhibit of this Notice of Decision with the County Recorder. The Notice of Decision shall run with the land. Proof of recording shall be made prior to the issuance of any permits and shall be filed with the Land Use Planning Division. Recording shall be at the applicant's expense. [MCC 39.1175]
- 3. The customary farm dwelling use, including dwelling structures and associated accessory structures (collectively referred to hereinafter as "dwelling use"), approved through this Permit is a "dwelling customarily provided in conjunction with a farm use on not high-value farmland soils, capable of producing the median level of annual gross sales," Former MCC 39.4265(B)(3). Any dwelling use of the Property pursuant to this Permit must be established and maintained in compliance with the criteria in Former MCC 39.4265(B)(3) and the other terms of approval of this Permit. Unless authorized by a separate permit, a dwelling use that is not established or maintained in compliance with the criteria in Former MCC 39.4265(B)(3) and the other terms of approval of this Permit is not allowed and all dwelling structures and accessory structures supporting such noncompliant dwelling use may be required to be removed from the Property. Upon request by the Planning Director, the Owner shall provide a report on the identity of the occupants of the dwelling approved through this permit and their relation to the farm use of the land as well as the annual gross sales for not more than a five year period prior to such request; the Planning Director shall not make such request without good reason nor make more than one such request within

- any three-year period. No such request shall be made earlier than one (1) year after final building inspection approval of the dwelling. The County shall provide the Owner a reasonable time to cure any violation. [Former MCC 39.4265(B)(3)]
- 4. Prior to the Planning Director's signoff for any building permit for the dwelling use, the Owner shall submit evidence to the Planning Director demonstrating that the subject tract is at least as large as the median size of those commercial farm or ranch tracts capable of generating at least \$10,000 in annual gross sales that are located within a study area which includes all tracts wholly or partially within one mile from the perimeter of the subject tract [the median size of commercial farm and ranch tracts shall be determined pursuant to OAR 60-33-135(3)] as required by *Former* MCC 39.4265(B)(3)(a).
- 5. Prior to the Planning Director's signoff for any building permit for the dwelling use, the Owner shall submit evidence to the Planning Director demonstrating that the subject tract is capable of producing at least the median level of annual gross sales of county indicator crops as the same commercial farm or ranch tracts used to calculate the tract size in subsection (a) of this section as required by *Former* MCC 39.4265(B)(3)(b).
- 6. Prior to the Planning Director's signoff for any building permit for the dwelling use, the Owner shall submit evidence that the subject tract is currently employed for a farm use, as defined in ORS 215.203, and submit an IRS Schedule F for the year(s) associated with the sales figures noted in the narrative in order to demonstrate that the farm activity on the property met or exceeded the median level of annual gross farm sales required by *Former* MCC 39.4265(B)(3)(b) [*Former* MCC 39.4265(B)(3)(c)].
- 7. Prior to the Planning Director's signoff for any building permit for the dwelling use, the Owner shall submit evidence that the dwelling will be occupied by a person or persons who will be principally engaged in the farm use of the land, such as planting, harvesting, marketing or caring for livestock, at a commercial scale as required by *Former MCC* 39.4265(B)(3)(f).
- 8. Prior to the Planning Director's signoff for any building permit for the dwelling use, the Owner shall submit a certified statement and supporting information and documentation by an Oregon licensed Professional Engineer that the proposed Stormwater drainage system satisfies all standards set forth in MCC 39.6235 and all other Stormwater drainage system standards in MCC Chapter 39 [MCC 39.6235(E)(3).
- Prior to the Planning Director's signoff for any building permit for the dwelling use, the Owner shall submit a current (August 12, 2022 or later) Septic Review Certification which reflects the stormwater drainage system in its approved location.
- 10. Prior to the Planning Director's signoff for any building permit for the dwelling use, the Owner shall submit revised building plans demonstrating that the height

- of any segment of the building meets the maximum allowed height of 35 feet as required by MCC 39.4245(C).
- 11. Prior to the Planning Director's signoff for any building permit for the dwelling use, the Owner shall submit evidence of compliance with the Requirements set forth in the Transportation Planning Review Memorandum dated August 10, 2022 and authored by Graham Martin, Senior Planner, see Attachment A.
- 12. Prior to the Planning Director's signoff off for any building permit for the dwelling use, the Owner shall submit product specification details for all exterior lighting demonstrating compliance with the County Dark Sky Lighting Standards as required by MCC 39.6850.
- 13. Prior to the Planning Director's signoff for any building permit for the dwelling use, the Owner shall submit a revised site plan demonstrating that the entire length of the access road/driveway and service corridor serving the development do not exceed 500 feet in length [MCC 39.5860(B)(3), OR submit a Wildlife Conservation Plan that satisfies the requirements of MCC 39.5860(C).
- 14. Prior to the Planning Director's signoff for any building permit for the dwelling use, the Owner shall submit a current (November 15, 2019 or later) Fire Service Agency Review form in order to determine the extent of ground disturbance needed to design an access road/driveway compliant with current fire code regulations as required by MCC 29.004.
- 15. Prior to the Planning Director's signoff for any building permit for the dwelling use, the Owner shall submit an approved Geologic Hazard permit or provide an acknowledgement from the Planning Director regarding the specific exemption applicable to the dwelling use per MCC 39.5075.
- 16. Prior to the Planning Director's signoff for any building permit for the dwelling use, the Owner shall submit an approved Erosion and Sediment Control permit per MCC 39.6225.
- 17. Prior to the Planning Director's signoff for any building permit for the dwelling use, the Owner shall sign and record in the deed records for the county a document binding the landowner, and the landowner's successors in interest, prohibiting them from pursuing a claim for relief or cause of action alleging injury from farming or forest practices for which no action or claim is allowed under ORS 30.936 or 30.937 as required by MCC 39.4240.
- 18. As an on-going condition, the property owner shall comply with the following:
 - a. The nuisance plants in MCC 39.5580 Table 1 shall not be planted on the subject property and shall be removed and kept removed from cleared areas and the mitigation planting areas on the subject property. [MCC 39.5860(B)(7) and (C)(5)].

Department of Community Services Transportation Division

https://multco.us/transportation-planning



1620 SE 190th Avenue, Portland, OR 97233 Phone: (503) 988-5050 Email: row.permits@multco.us

MEMORANDUM

TO: Scott Reed, applicant

CC Jessica Berry, Transportation Planning & Development Manager

Carol Johnson, Land Use Planning Director

FROM: Graham Martin, Senior Planner (email: row.permits@multco.us)

DATE: August 10, 2022

ADDRESS: 12424 NW Springville Rd (R324300, R324339, R501639)

SUBJECT: Transportation Planning Review comments

Ref. Nos. T2-2021-14981 (Multnomah County Land Use)

EP-2022-16021 (Multnomah County Transportation)

Applicant submitted a Transportation Planning Review (TPR) form and ROW permit application form on July 16, 2022. The request for the TPR was for a renewal of a previously issued ROW permit (ref 80244) for a single access to the property. This permit was issued as a requirement pursuant to Land Use and Transportation Planning Reviews undertaken in 2014 (T2-2014-3377; EP-2014-3418) for a single family dwelling and access to the dwelling. Permit 80244 was not completed and closed out consistent with the terms and provisions, drawings, or the 120-day time frame, of the permit issued in 2017 (discussed more below and in appendices).

The applicant sought to renew the permits for the single family residence and this was denied by Land Use Planning and is subject to appeal by the applicant (T2-2021-14981. One of the reasons for Land Use denying the request for renewing the Land Use permits was incomplete information in the application submission. While the applicant contacted Transportation Planning in November 2021, and was informed that a new review would be required because there had been transportation code amendments and that the ROW permit had expired, the submission for a new TPR was only made in July 2022.

Subsequent to the email exchange in November 2021, the applicant also sought to close out permit 80244 on May 26, 2022. In response the applicant was informed that the permit had expired and was not completed and closed out consistent with the terms and

had expired and was not completed and closed out consistent with the terms and provisions, or time frame, of the permit issued in 2017.

Appendices A-I show the email exchanges, in chronological order, between County Transportation and the applicant, with the last email from County Transportation on June 6, 2022, prior to the request on July 16, 2022 for a new TPR (this review).

The comments provided in this memorandum are based on the information provided/available to County Transportation. While every effort has been made to identify all related standards and issues, additional issues may arise and other standards not listed may become applicable as more information becomes available.

County Transportation Standards:

- Road Rules (MCRR): https://www.multco.us/file/70143/download
- Design & Construction Manual (DCM): https://multco.us/file/16499/download

REQUIREMENTS

- 1. The current conditions exceed the one access per property in County Transportation Standards. Applicant can retain one access and close all other access points in a permanent manner to meet this standard or apply to establish these accesses through either the Existing Non-Conforming Access code (MCRR 4.700) or a Road Rules Variance application (MCRR 16.000).
- 2. In addition to 1 above, applicant will need to ensure all access points meet:
 - a. access spacing standards (MCRR 4.300; DCM Table 1.2.5); and
 - b. access width standards (MCRR 4.400; DCM Table 1.2.4); and
 - c. meet County stopping sight distance requirements (MCRR 4.500); or
 - d. provide evidence that establish Existing Non-Conforming Accesses (MCRR 4.700) or include these in a Road Rules Variance application (MCRR 16.000).
- Applicant needs to provide County Transportation with current traffic movements from the site for all the different agricultural uses and other permitted uses to be able to make a determination about a transportation impact from addition of an agricultural dwelling on the site (MCRR 3.000; 5.300).
 - a. No right of Way dedication is required (MCRR 6.100A).
 - Applicant completed deed restriction and non-remonstrance agreement, as part of previous approvals (T2-2014-3377; EP-2014-3418) [MCRR 9.500]
- 4. After land use approvals, establishing Existing Non Conforming Accesses or Road Rules Variances, and prior to construction,

- applicant will be required to obtain a new ROW(driveway) permit for all accesses to be retained at the property [MCRR 18.250].
- 5. Applicant may be required to submit a revised <u>stormwater</u> <u>certificate and report</u>, taking into account the requirement for paved aprons which will be required for approved accesses [MCRR <u>26.150</u>]. Applicant should be aware that Land Use Planning may have additional requirements, as a result of any additional or new grading being undertaken in Environmental Overlay zones, if applicable.

TRANSPORTATION PLANNING REVIEW

ACCESS STANDARDS MCRR 4.200 Number of Accesses Allowed:

One driveway access per property is the standard for approval pursuant to the Multnomah County Code.

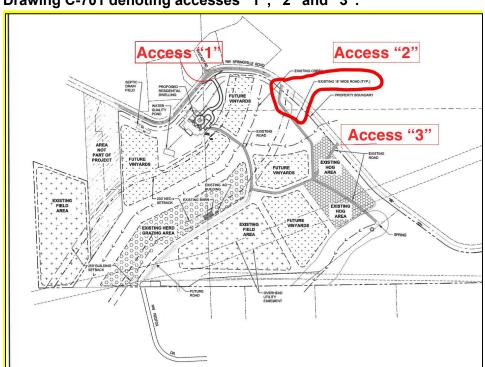
One access is proposed in the drawings submitted for the dwelling (T2-2021-14981) and this Transportation Planning Review. While a driveway permit (80244) was issued for a single access to the property in 2017, this has since expired. The applicant sought to inform that the work on the driveway was completed. The work to start and complete permit 80244 was not undertaken per the terms and provisions of the permit. Furthermore, the permit was valid only for 120 days in order for the work to be completed and closed out by our Inspector. This was communicated to the applicant in emails in May/June 2022 (see appendix 1). County Transportation does not consider the driveway providing access to the proposed dwelling to be completed with the land use approval (T2-2014-3377) granted in 2014 and permit 80244.

The drawing set provided for this Transportation Planning Review, dated January 2022, includes drawing C-701 which is annotated with two additional access points on the eastern frontage of the subject property. These are labeled in excerpts below as accesses "2" and "3". Excerpts from aerial photography and recent (April 2022) Google Street View photos show these additional accesses below. A fourth, gated access (access "4"), not identified on any submitted plan, has also been identified on Google Street View¹. See map/aerial photo and Google Street View excerpts on following pages below.

¹

These accesses have not been subject to prior Transportation Planning Review, approval, or permitting.

The current conditions exceed the one access per property in County Transportation Standards. Applicant can retain one access and close all other access points in a permanent manner to meet this standard or apply to establish these accesses through either the Existing Non-Conforming Access code or a Road Rules Variance application. See sections on Existing Non-Conforming Accesses (MCRR 4.700) and Road Rules Variances below (MCRR 16.000).



Drawing C-701 denoting accesses "1", "2" and "3".

Aerial Photography (2020) showing access "1", "2" and "3"



Access "1" (Google Street View, April 2022)



Access "2" (Google Street View, April 2022)



Access "3" (Google Street View, April 2022)



Approximate location of Access "4" (aerial mapping and Google Street View, April 2022).





MCRR 4.300 *Location:* All new access points shall be located so as to meet the access spacing standards laid out in the Design and Construction Manual.

For a road classified as a Rural Collector, the minimum access spacing standard is 98 feet.

Applicant will need to demonstrate that Accesses "1", "2", "3" and/or "4" (see above) meet access spacing standards.

MCRR 4.400 Width

The County standard for an agricultural access width is 20 to 35 feet (MCDCM Table 1.2.4). The applicant proposes a 20 ft wide access. Proposed access is within the parameters set out in County Standards.

Access "1" is shown on plan C-401 to be 25 feet wide at the ROW. Proposed access is within the width parameters set out in County Standards. Access "2" and "3" do not have a specified width on any of the submitted plans. Furthermore, access "4" is not shown on any plans and also does not have a specified width.

Applicant can meet County standards by retaining one access which meets access width standards (MCRR 4.400; DCM Table 1.2.4) and close all other access points in a permanent manner, or apply to establish these accesses through either the Existing Non-Conforming Access code (MCRR 4.700); or apply for a Road Rules Variance application (MCRR 16.000).

MCRR 4.500 Sight Distance: All new or altered access points to roads under the County's jurisdiction must have a minimum sight distance equal to the standards in the Design and Construction Manual and AASHTO's A Policy on Geometric Design of Highways and Streets.

For a road classified as a Rural Collector, with a speed limit of 40 mph, the minimum stopping-sight distance (SSD) is 305 feet (flat topography).

The applicant submitted a sight-distance memo prepared at County Transportation request in 2014 (EP-2014-3418) as part of the prior Transportation Planning Review for the agricultural dwelling (T2-2014-3377). This was prepared for "access 1" only. County Transportation was satisfied with the findings of the sight distance analysis and attached it to driveway permit 80244, issued in 2017, which is now expired.

To retain accesses "2", "3" and/or "4", the applicant can:

- a) Provide documentation to establish the access as an Existing Non-Conforming Access (MCRR 4.700); or
- b) Provide Sight-Distance verification from a registered traffic engineer to the County for review; or
- Apply for a Road Rules Variance (MCRR 16.000) see below. A Road Rules Variance may also need a sight-distance verification to support the application (see MCRR 16.225 C).

EXISTING
NON
CONFORMING
ACCESS

Apply for an Existing-Non Conforming Access (MCRR 4.700) to retain more than one access onto NW Springville Rd. This requires the applicant to provide documentation, usually in the form of a zoning or building permit application that shows that the accesses have previously been approved via a land use/planning review.

MCRR 4.700 states:

A. Access locations that were previously approved through a prior land use decision but for which there is no record of an access permit having been granted by the County, are accepted as Existing Non-Conforming Accesses (ENCA). An ENCA is treated as any other accepted non-conforming use and may be subject to waiver of right if the non-conforming use is disrupted for a period of two (2) years or longer.

It is the burden of the applicant to show prior land use approval for the ENCA. including the final approved decision of the requisite land use jurisdiction; the following must be met for a valid ENCA:

- 1. Does not qualify for any alteration, replacement or expansion of the existing conditions.
- 2. Must be reviewed and approved for potential stormwater impacts.
- 3. Must be reviewed and approved by the local fire district.

An ENCA must obtain an access permit once it is determined to meet these provisions.

ROAD RULES VARIANCE

Apply for a Road Rules Variance (MCRR 16.000) to retain accesses to the property which have been identified as exceeding County standards (see more details above):

MCRR 4.200: more than one access to the property:

MCRR 4.400: access widths for accesses "2", "3" and/or "4",, as these are not yet confirmed to meet County width standards;

MCRR 4.500: ensure sufficient sight-distance from accesses "2", "3" and/or "4", to meet County standards. A sight distance analysis should be submitted as part of the road rules variance application (see MCRR 4.150 B and C; MCRR 16.225C).

A Road Rules Variance application is equivalent to a type II land use application and requires neighbor notification.

The fee for a road rules variance application is \$1410. Contact row.permits@multco.us to obtain the necessary requirements and forms to submit a road rules variance application.

TRANSPORT.

Transportation Impact [MCRR 5.000]

...any new construction or alteration which will increase the number of trips generated by a site by more than 20 percent, by more than 100 trips per day or by more than 10 trips in the peak hour shall be found to have a Transportation Impact. A minimum increase of 10 new trips per day is required to find a transportation impact. [MCRR 5.300]

A new dwelling generates 10 trips (9.52 rounded up) per day, according to the ITE Trip Generation Manual.

Applicant needs to provide County Transportation with current traffic movements from the site related to all the different agricultural uses and other permitted uses at the site to be able to make a determination about a transportation impact from addition of an agricultural swelling on the site.

IMPROVE-MENTS

Dedication of Right of Way [MCRR 6.100A]:

The minimum County standard right of way width for a Rural Collector road is 60 feet. The ROW width of NW Springville Rd is 60 feet which meets the preferred ROW width standard. **No ROW dedication is required.**

Frontage Improvement Requirements [MCRR 6.100B]

Once the accesses have been established through an Existing Non Conforming Access or Road Rules Variance application, the applicant will be required to apply for a driveway permit (MCRR 18.250) and meet the rural access standard drawing specification (ODOT Standard Drawing RD715; MCDCM 2.1.1).

ROW PERMITS

Access/Encroachment (driveway) Permit [MCRR 18.250]

Once the accesses have been established through an Existing Non Conforming Access or Road Rules Variance application, the applicant will be required to apply for a driveway permit (MCRR 18.250) and meet the rural access standard drawing specification (ODOT Standard Drawing RD715; MCDCM 2.1.1).

Driveway Permits: https://multco.us/drivewaypermit

STORM-WATER REVIEW

Applicants for a development or redevelopment that impacts impervious surface will be required to provide a Stormwater certificate and/or analysis showing method of and ability to retain Stormwater on site. Stormwater solutions must be consistent with Multnomah County Design and Construction Manual standards [MCRR <u>26.150</u>].

Applicant may be required to submit a revised <u>stormwater</u> <u>certificate and report</u>, taking into account the requirement for paved aprons which will be required for approved accesses. Applicant should

be aware that Land Use Planning may have additional requirements, as a result of any additional or new grading being undertaken in Environmental Overlay zones, if applicable.

County Transportation will review to ensure no impacts on County Transportation facilities.

FEES

- Road Rules Variance application (and notice fee): \$1477 (\$1200 + \$277)
- ROW Permit application: \$300, with \$1870 refundable deposit.

Applicant will be sent an e-invoice for fees upon submission of materials to row.permits@multco.us.

APPENDICES

- A. Email from applicant, November 23, 2021, regarding being informed by Land Use Planning that a new transportation planning review would be required.
- B. County Transportation responses to applicant on November 24, 2021
- C. Email from applicant, May 26, 2022, to County Transportation seeking to close out driveway permit 80244. Copy of permit 80244 provided by applicant.
- D. Email on May 31, 2022 to applicant notifying that a new transportation planning review and permit would be required.
- E. Email from applicant on May 31, 2022 with copy of ROW permit 80244.
- F. Email on May 31, 2022 to applicant notifying that ROW permit 80244 was not completed and closed out per permit requirements.
- G. Email from applicant on Jun 5, 2022 to County Transportation seeking a response about the permit.
- H. Email on June 6, 20222 to applicant notifying that ROW permit 80244 was not completed and closed out per permit terms and provisions.

APPENDIX A



Right of Way Permits < row.permits@multco.us>

Fwd: Fw: 12424 NW Springville Road, Portland

Scott Reed <springwoodacresfarm@gmail.com> To: row.permits@multco.us

Tue, Nov 23, 2021 at 10:45 AM



External Sender - Be Suspicious of Attachments, Links, and Requests for Payment or Login Information.

ROW Permits.

I am renewing my land use approval for a single family home at 12424 NW SPringville Road. I was told by LUP that I need to submit a "current Transportation Planning form completed by the County Right-of-way office in 2021". Attached is the previous application and permit. We completed this work in 2018. I am not sure what to apply for now that the new driveway is installed.

Let me know what you think the next steps are for getting a "current Transportation Planning form completed by the County Right-of-way office in 2021".

Thanks, Scott Reed (914) 391-6995

--

Thanks, Scott Reed Springwood Acres LLC 12424 NW Springville Road Portland, OR 97229 (914) 391-6995



APPENDIX B



Right of Way Permits < row.permits@multco.us>

Fwd: Fw: 12424 NW Springville Road, Portland

Right of Way Permits <row.permits@multco.us>
To: Scott Reed <springwoodacresfarm@gmail.com>

Wed, Nov 24, 2021 at 11:42 AM

Hi Scott

Some of our Road Rules and forms have changed since the last time we reviewed this in 2017. The driveway permit you attached is expired (it is only valid for 120 days from issue, unless it has been built per our requirements, inspected and approved). It sounds like you have done some work though - can you please clarify what you mean by installing the driveway?

To begin your review, please complete your details in the following form.

We'll also need updated plans which will be consistent with the plans required for the land use application.

If you have been requested by land use to provide a new stormwater certificate and report, please also provide that along with your form and plans for us to review.

Once we have checked the above, we can begin the process for issuing an updated driveway permit.

A summary of our process and fees can be found here. Once we have your documents, I'll send out an e-invoice for our fees.

Let me know if you have any questions.

thanks,

Graham

Transportation Planner

Right-of-Way Permits

Multnomah County Transportation Division

Bridges: 1403 SE Water Ave | Portland, Oregon 97214 | Phone: 503.988.3757 Roads: 1620 SE 190th Ave | Portland, Oregon 97233 | Phone: 503.988.5050

Please Note: Cornelius Pass Road in Multnomah County was transferred to ODOT on March 1, 2021. Any permits for encroachment, construction, or overdimensional vehicle travel must be permitted through ODOT.

ROW Website

Learn about the Transportation Development Review Process Road and Bridge Permit Applications

APPENDIX C



Right of Way Permits < row.permits@multco.us>

ROW Permit No. 80244

scott reed <scottloganreed@yahoo.com>

Thu, May 26, 2022 at 2:07 AM

To: Right of Way Permits < row.permits@multco.us>

Cc: Eileen CUNNINGHAM <eileen.cunningham@multco.us>, scott reed <stacynicolereed@yahoo.com>



External Sender - Be Suspicious of Attachments, Links, and Requests for Payment or Login Information.

Eileen,

We completed the work for the driveway (access permit #80244) in 2018 at our farm (12424 NW Springville Road, Portland, OR 97229). Is there anything else we need to do to finalize this driveway with your team?

Thanks, Scott Reed (914) 391-6995





Date Started:	
Final Inspection:	
Approved By: Yes	No
Remarks:	-

MULTNOMAH COUNTY, OREGON

DEPARTMENT OF COMMUNITY SERVICES
L'AND USE & TRANSPORTATION PROGRAMRIGHT-OF-WAY PERMIT SECTION
1620 SE 190TH AVENUE
PORTLAND, OREGON 97233
503-988-3582 - FAX: 503-988-3389

APPLICATION FOR A PERMIT TO USE PUBLIC ROAD RIGHT OF WAY UNDER THE JURISDICTION OF MULTNOMAH COUNTY (COUNTY TO FILL OUT THIS SECTION)

Permit No. 80244District: 1

County Maintained: Rural Collector

Application Fee: \$90

Deposit: \$1,000

Check No.: ______

Ins. Req'd: Yes

FOR APP			ease print)	36. 14	
Name:	SCOTT	KE	60	100	
			BENFI	ELD	DRIVE
	PORT	LAN	0.00	97	229

E-mail Address: Scottlogan reede yahoo.com

Phone/Fax: 914-391-6995 (CECL)

Contact Person: SCOTT REGO

ROADS AND LOCATIONS COVERED BY THIS PERMIT:

Road	Specific Location	Side of Road	Distance from		Buried Cable or Pipe	
Hoad	Specific Location		Center Line	R/W Line	Depth	Size & Kind
NW SOCINGVILLE PD	12460 NW Sopravine PD	SOUTH	18'	0'	_	-
TOTAL TOTAL PROPERTY.	55) 2 MON# - 2 HAR LIVE L	de Same Same				
The Martin Military			The second second			

GENERAL APPLICATION/PERMIT TERMS:

- Upon approval of this Application by Multnomah County by the indicated signature below, this page shall become the first page of the Permit and the Applicant shall become the "Permittee."
- 2. Permittee must notify Multnomah County at 503-988-3582, at least one business day (24 hours) before commencing work under this permit.
- 3. Except as allowed under the Multnomah County Road Rules Section 18, Subsection 18.250, Permittee must complete any authorized demolition, installation, construction, placement, or similar work activities in the road right-of-way not later than 120 days after Permit Effective Date. Any extension of time beyond that period is subject to the sole discretion of Multnomah County.
- 4. Any Permit issued pursuant to this Application shall be applicable only to the specific public road right(s)-of-way under the Jurisdiction of Multnomah County authorized and identified herein. Applicant must obtain an additional permit or consent from Multnomah County for the use of 'any, other public road right(s)-of-way under the County's Jurisdiction.
- 5. Applicant must obtain the consent from the appropriate authority for the use of any roads, highways, and streets that are not under Multnomah County's Jurisdiction
- 6. This Permit shall not be effective until a construction plan; specifications or other similar documentation has been reviewed and approved by the County Engineer or designate and incorporated into the Permit.
- 7. This Permit includes the "Permit Provisions" attached hereto and which are incorporated by this reference.

 (Authority, ORS 374 305 ORS 374 330; MCC Chapters 27 and 39)

(Authority: ORS 374.305-ORS 374.330; MCC Chapters 27 and 29)

APPLICANT: By the authorized signature below, Applicant (Permittee) accepts and agrees to all the requirements, terms, conditions and provisions of this Permit.	MULTNOMAH COUNTY DEPARTMENT OF COMMUNITY SERVICES:
Authorized Signature: Print Name: Scott Peep	Permit Approved By:
Title: DWNER	Print Name: Eileen Cunningham Title: Transportation Planner
Date of Application: 04/14/17	Permit Effective Date: 6/19/17

RIGHT-OF-WAY USE PERMIT PROVISIONS

- (A) This Permit is issued by Multnomah County as the jurisdictional authority (hereinafter "County") over the Right-of-Way described on Page 1 of this Permit (the "Right-of-Way") to the Permittee (County and Permittee hereinafter collectively referred to as the "Parties") and controls all aspects of the Right-of-Way Use(s) set forth on Page 1, and as further provided in and subject to:
 - If applicable, Exhibit A, which shall consist of any plans, specifications, drawings, or other design documents (collectively referred to as the "Plans") attached hereto, or as the Parties agree in writing to amend or revise said Exhibit A;
 - 2. If applicable, Exhibit B to Right-Of-Way Use Permit for Construction ("Exhibit B") attached hereto.
 - 3. If applicable, Exhibit C, the Consulting Engineer's Statement, attached hereto.
 - 4. To the extent applicable, Exhibits A, B and C are hereby incorporated as a part of this Permit.

This Permit does not authorize any activity on privately owned property. Should Permittee's activities encroach beyond the boundaries of the Right-of-Way covered under this Permit or otherwise exceed the jurisdictional authority of the County; Permittee shall obtain written consent from any owners of property abutting the Right-of-Way before beginning any work under this Permit.

- (B) Exhibit A shall not be changed, altered, or modified without first obtaining the written consent of the County Engineer or the County Engineer's designate or as otherwise provided in Exhibit 1.
- (C) This Permit is subject to ORS Chapter 374 and incorporates the following rules adopted by Multnomah County pursuant to Multnomah County Code Chapter 29:
 - 1. The Multnomah County Road Rules (MCRR), dated March 23, 2004 or as the MCRR shall be amended, and
 - 2. The Multhomah County Design and Construction Manual (DCM), dated June 20, 2000; or as the DCM shall be amended.
- (D) For purposes of this Permit, the term "Permittee" shall refer to all parties acting under this Permit, including the property owner, the developer (if different than the owner) and any contractor responsible for or performing the work authorized under this Permit. All such parties acting through authorized representatives with the authority to bind each party shall sign this Permit. No action or work of any kind may proceed under this Permit without the binding signatures of all the parties as Permittees. The use of the term "Permittee" or "Permittees" in this Permit shall be used interchangeably and shall not be intended to limit the number of parties that are Permittees on this Permit.
- 2. (A) The County contact to coordinate work activities on the Right-of-Way shall be: phone: (503) 988-3582, e-mail: ROW.Permits@multco.us.
 - (B) Permittee contact person shall be: (supply name, address, telephone and email contact information)
- Prior to beginning any work or activities under this Permit, the Permittee shall confirm in writing to the County that all Permittees have obtained a commercial general liability insurance policy that provides: (i) for a combined single limit of not less than \$1,000,000 per each incident or occurrence, and with an annual aggregate limit of not less than \$2,000,000; (ii) for extended reporting period coverage for claims made within two years after the activities, work or associated work authorized under this Permit is completed; (iii) for the County, its officers, employees and agents to be named as additional named insureds for all activities, work or associated work being authorized under this Permit. This Permit is automatically revoked without further action if the insurance is permitted to lapse, is canceled, or for any other reason becomes inoperative. Insurance policy limits quoted herein are minimums set for 2014 and shall be subject to County review and adjustment annually.

- 4. (A) The Permittees agrees to defend, indemnify, and hold harmless the County, its officers, employees, and agents (the "Indemnitees") from:
 - 1.All claims, demands, suits, liabilities, damages, losses, costs, or expenses including, but not limited to, attorney's fees that the Indemnitees may sustain or incur on account of any damage to or destruction of any property that the County may own or in which it may have an interest;
 - 2. All claims; demands, suits, liabilities, damages, losses, costs or expenses including, but not limited to, attorney's fees on account of any damage to or destruction of any property belonging to any person, firm or corporation; and
 - 3. All claims, demands, suits, liabilities, damages, losses, costs, or expenses including, but not limited to, attorney's fees on account of any damage resulting from injury to or death of any person or persons,

which arise out of or are in any way connected with the activities conducted or work performed under this Permit by the Permittees, their officers, employees, contractors, agents, or invitees.

(B) Permittees agree to defend, indemnify, and hold harmless the Indemnitees from all claims, demands, suits, liabilities, damages, losses, costs, or expenses which arise out of or are in any way connected with the use, generation, manufacture, storage, discharge, release, disposal, transportation, or possession of Hazardous Materials by the Permittee, its, employees, contractors, agents, lessees, or invitees at any time during the term of this Permit at the Permit Site. "Hazardous Materials" means: (a) any petroleum, including crude oil or any fraction thereof, natural gas, natural gas liquids, liquefied natural gas, or synthetic gas usable for fuel, or any mixture thereof, flammable substances, explosives, radioactive materials, hazardous wastes or substances, toxic wastes, wastes or substances or any other materials or pollutants which: (1) pose a hazard to the Permit Site or to persons on or about the Permit Site, or (2) cause the Permit Site to be in violation of any federal, state, or local law, ordinance, regulation, code, or rule relating to Hazardous Materials; (b) asbestos in any form which is or could become friable, urea formaldehyde foam insulation, transformers, or other equipment which contain dielectric fluid containing levels of polychlorinated biphenyls in excess of fifty (50) parts per million; (c) any chemical, material, or substance defined as or included in the definition of "hazardous substances," "hazardous wastes," "hazardous materials," "extremely hazardous waste," "restricted hazardous waste," "waste" or "toxic substances," or words of similar import under any applicable local, state, or federal law or under the regulations adopted or publications promulgated pursuant thereto including, but not limited to, the Comprehensive Environmental Response, Compensation and Liability Act of 1980, as amended, 42 U.S.C. § 9601, et seq.; the Hazardous Materials Transportation Act, as amended, 49 U.S.C. § 1801, et seq.; the Resource Conservation and Recovery Act, as amended, 42 U.S.C. § 6901, et seq.; the Federal Water Pollution Control Act, as amended, 33 U.S.C. § 1251, et seq.; and (d) any other chemical, material or substance, exposure to which is prohibited, limited, or regulated by any governmental authority or may or could pose a hazard to the health and safety of the owners and/or occupants of property adjacent to or surrounding the Permit Site.

(C) The Permittees obligations under Section 3 and Section 4 herein, shall survive the termination of this Permit.

- 5. Traffic control is the responsibility of the Permittee and shall be performed in accordance with the Manual of Uniform Traffic Control Devices and Oregon Supplements. The Permittee shall submit a copy of the traffic control plan for County review and approval not less than five working days prior to the date the activities or work authorized under this Permit are scheduled to begin. Work or activities shall not begin until written approval of the traffic control plan is obtained from the County Engineer or the County Engineer's designate.
- 6. The Permittee shall provide the name and telephone contact number for its Project inspector and a 24-hour emergency telephone number(s) for its contractor prior to beginning activities or work under this Permit.
- 7. ATTENTION: Oregon law requires you to follow rules adopted by the Oregon Utility Notification Center (the "Center"). Those rules are set forth in OAR 952-001-0010 through OAR 952-001-0090. You may obtain copies of the rules by calling the Center. The telephone number for the Center is (503) 232-1987.
- 8. No modification shall be made to any fixture or installation as shown on Exhibit A and authorized under this Permit without prior approval from the County. Failure to comply with any term or condition of this Permit shall be cause for revocation. The County reserves the right to stop the activities or work performed under this Permit for failure to comply. All costs associated with activities or work stoppage or revocation as provided herein are the responsibility of the Permittee, and all costs shall be borne by the Permittee.

- 9. The Permittee shall restore the Right of Way to an equal or better condition than existed prior to the activities or work authorized under this Permit. The Permittee is responsible for quality control of all demolition or new construction made to the Right of Way. The County may perform spot inspections to monitor quality control. The Permittee shall correct all construction work that does not conform to County standards. The County may require additional work to return the Right of Way to "as good" or "better" condition.
- 10. The Permittee shall be in compliance with all federal, interstate, state, regional, and local laws, regulations, rules, and ordinances, pertaining to all the activities or work performed under this Permit including, but not limited to, obtaining all necessary and applicable construction and erosion control permits and approvals prior to beginning the activities or work authorized under this Permit and compliance with all applicable business licenses, OSHA rules and regulations.
- 11. County shall have the right, without notice, at any time including during any of Permittee's activities or work of any kind in the Right of Way, to enter and occupy the entire or any part of the Right of Way for the purpose of inspecting, maintaining, repairing, renewing, replacing or reconstructing the Right of Way, or any replacement facility thereto as County in its sole discretion shall deem necessary and appropriate.
- 12. County's activities described in Section 11 may require Permittee or its officers, employees, contractors, agents, vendors, lessees, sublessees or invitees (collectively "Permittee Parties") to remove any fixtures, installations or personal property including but not limited to, vehicles, machines, tools and equipment from the Right of Way. Upon entry, County shall, without liability to Permittee Parties, have the right to remove any such fixtures, installations or personal property from the Right of Way as may be necessary to accomplish the required work. County shall have no obligation to restore or repair any improvements removed or damaged in the performance of County's work. Permittee Parties agree that County shall have no obligation to restore the Right of Way or Permittee Parties' improvements and County shall have no liability to Permittee Parties for any disruption of Permittee Parties' business, for loss of Permittee Parties' real or personal property, for Permittee Parties' lost profits or for any other loss incurred by Permittee Parties as a result of such entry or as a result of Permittee Parties being required to vacate the Right of Way pursuant to the terms of this Section 12.
- 13. Either Subsection 13 (A) or (B) shall be applicable depending on the location. The applicable and non-applicable Subsection shall be marked where indicated.

 - (B) For Other Uses and For Uses in Roads in Cities: The County reserves the right to revoke this Permit at any time in the event the County determines the permitted work or activities, including any fixtures, installations or personal properties in the Right of Way; are in conflict with a County improvement project; public need requires it, or the Permittee fails to comply with the conditions of this Permit. No expenditure of money, lapse of time, or other act or thing shall operate as an estoppel against the County or be held to give the Permittee any vested or other right. Upon revocation of this Permit, the Permittee shall within 30 days of receiving notification, remove, relocate, or abandon (if consented to by the County), all fixtures, installations or personal property in the Beight of Way and restore the Right of Way as directed by, and to the satisfaction of, the County:

 Applicable

 Not Applicable
- 14. (A) The Owner of the Property that directly abuts or is adjacent to the Right of Way covered under this Permit and who has signed this Permit as one of the Permittees shall bear the responsibilities imposed under ORS 374.315 to ORS
 274.320 on the "applicant" and the "owner" with respect to maintenance, repair or removal, as applicable to the type of Project authorized under this Permit, or in the alternative as the County may authorize by Code or Rule with respect to said responsibilities.
 - (B) As provided in the MCRR at Subsection 18.130 and consistent with ORS 374.320, the County reserves the right to revoke this Permit at any time by mutual consent; for failure of the Applicant to abide by the terms and conditions of the Permit, to protect the public safety as determined by the County Engineer or by operation of law.

- (C) Additional Indemnity. The Permittee that is the Owner of the Property as identified in Subsection 14.A, also agrees to defend, indemnify, and hold harmless the County, its officers, employees, and agents (the "Indemnitees") from:
 - 1.All claims, demands, suits, liabilities, damages, losses, costs, or expenses including, but not limited to, attorney's fees that the Indemnitees may sustain or incur on account of any damage to or destruction of any property that the County may own or in which it may have an interest;
 - 2. All claims, demands, suits, liabilities, damages, losses, costs or expenses including, but not limited to, attorney's fees on account of any damage to or destruction of any property belonging to any person, firm or corporation; and
 - 3. All claims, demands, suits, liabilities, damages; losses, costs, or expenses including, but not limited to, attorney's fees on account of any damage resulting from injury to or death of any person or persons;

which arise out of or are in any way connected with the installation, construction, alteration, placement of any object or fixture; or the planting or placement of any vegetation; or the modification of the previous existing construction in the Public Right of Way under this Permit.

15. (A) Miscellaneous Provisions.

As per the attached site distance analysis, clear and maintain vegetation near the access to provide a minimum of 350 feet of sight distance in the eastern direction.

- 1. This permit authorizes construction of a new 20 ft wide asphalt approach to NW Springville Road at the (descriptive location) of the property at (address). As noted in Multnomah County Design and Construction Manual (DCM), driveway must not encroach on any neighboring frontage, and the top of the driveway ramp must start at least 0.6 meters (2 feet) from the property line. The driveway location is shown on attached site plan.
- 2. The individual/contractor doing the work under this permit is required to notify this office (503-988-3582) for inspection 24 hours prior to any work being done under this permit. Leave message with permit number, location, name of caller, and phone number if necessary.
- 3. The driveway access is to be asphalt from right-of-way (ROW) to edge of road pavement. ROW width for this road is (use maps and DCM to determine width based on functional class). Asphalt approach should be paved from edge of roadway to X feet from centerline (based on ROW width)
- 4. The asphalt shall meet requirements provided in Multnomah County standard general detail (see attached).
- 5. The existing edge of the road pavement shall be sawcut as directed by the County inspector to provide a clean butt-joint between old and new asphalt pavement.
- 6. Immediately prior to placing the final asphalt wearing surface, the existing pavement shall be cleaned, removing all loose material, and coated with hot liquid asphalt tack coat to ensure a bond with the new asphalt surfacing. The restored pavement shall be finished to a smooth riding surface and to the grade of the surrounding undisturbed pavement. The final pavement joints are to be sealed and sanded. The County inspector shall be contacted 24 hours prior to paving the driveway connection to the County Road.

1911			-	20		
(B) Per	mittee's Initials fo	or Signature:		1		
		White Highlight Is a	1 1 10 10 10	Face Policy Community	91	100

(Add any specific special terms or conditions unique to the Permit Site here. Permittee must initial here to indicate acceptance of the additional special terms and conditions. Add additional sheets as necessary.)

SCOTT L REED STACY N REED

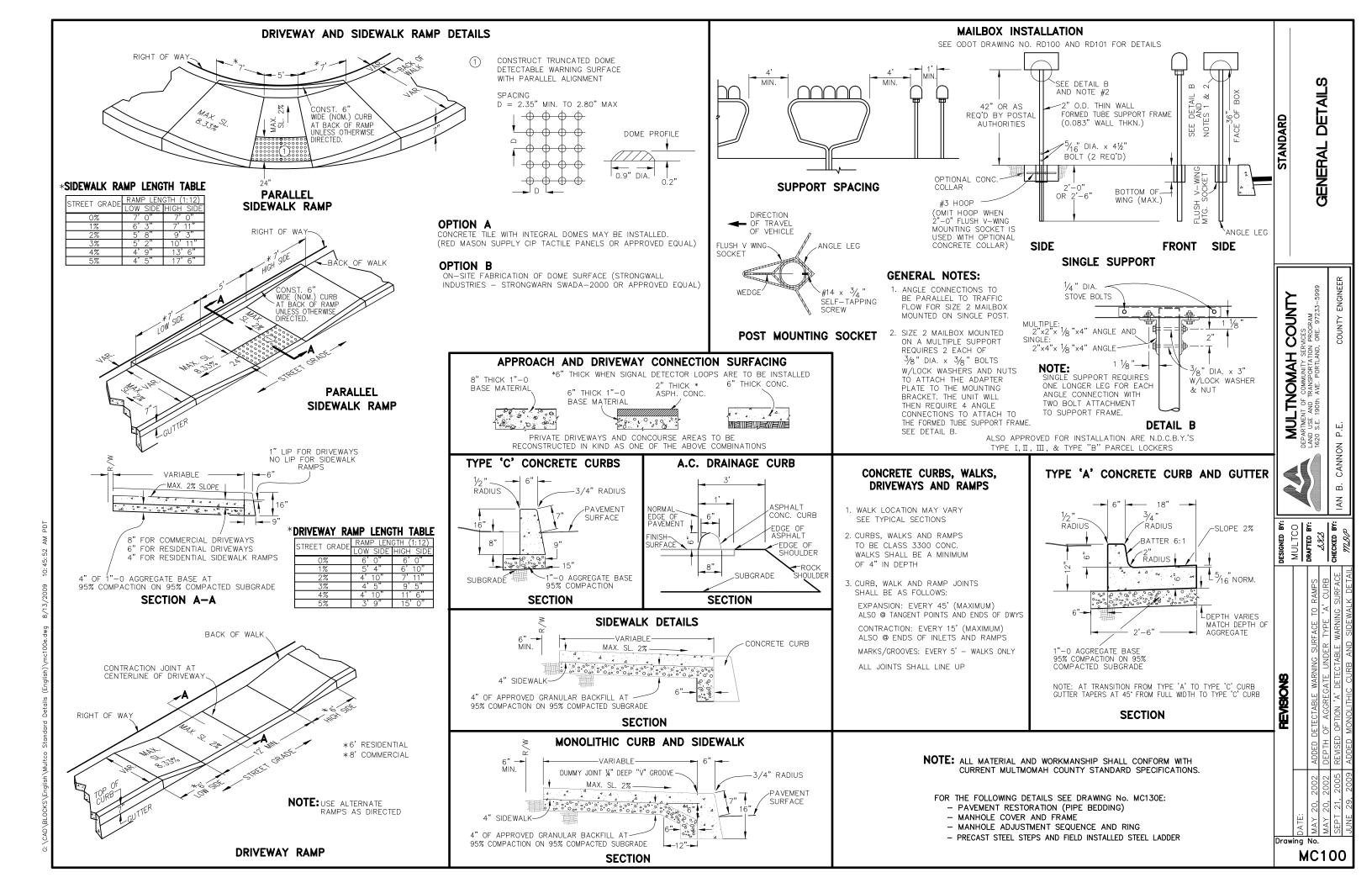
1381 NW BENFIELD DR
PORTLAND, OR 97229-9151

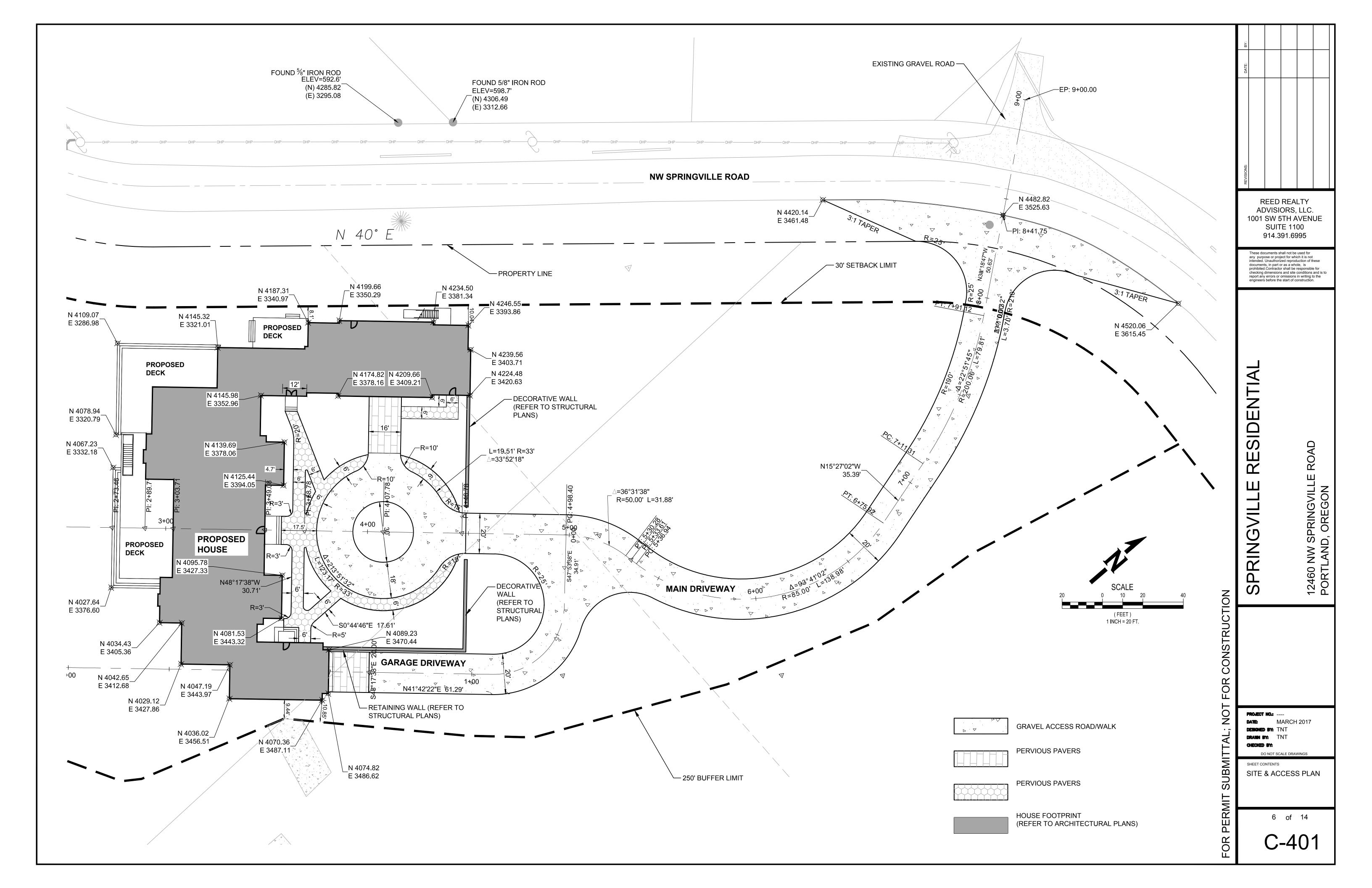
Pay To The MUCTNOMAH COUNTY \$ 1,000 cc
Order Of THOUSAND Too Dollars

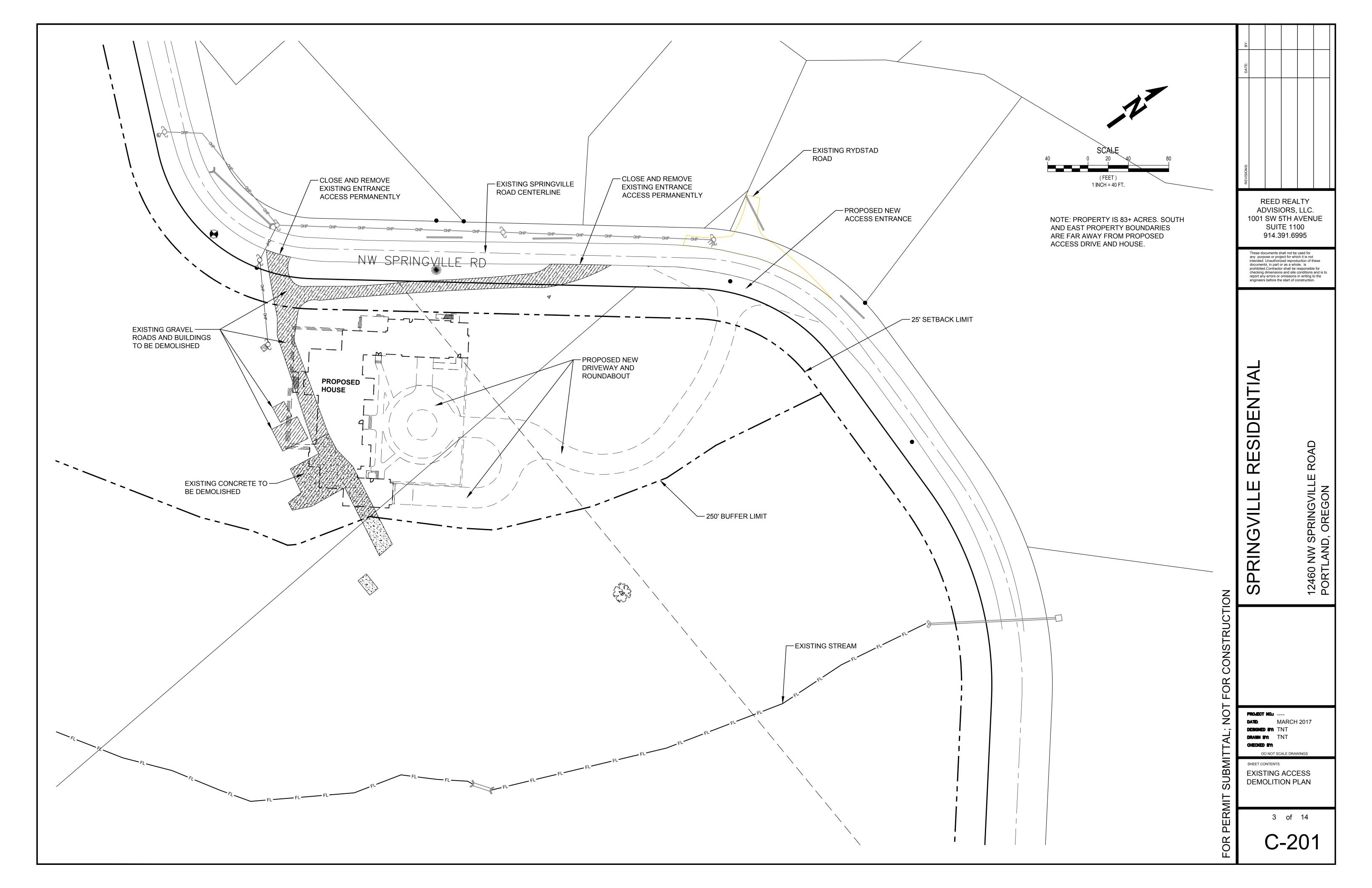
Bank of America

For Spanburge - Rowt 80244

Harland Clarke







TECHNICAL MEMORANDUM

To:

Scott Reed

FROM:

William Farley, El

Todd Mobley, PE, PTOE

DATE:

April 1, 2014

SUBJECT: 12535 NW Springville Road

Sight Distance Evaluation



321 SW 4th Ave., Suite 400 Portland, OR 97204 phone: 503.248.0313 fax: 503.248.9251 lancasterengineering.com

This memorandum analyzes sight distance at the proposed driveway access for the property located at 12535 NW Springville Road in Multnomah County, Oregon. The proposed driveway for the property is located directly opposite of NW Rystadt Road and will be used for a single-family dwelling to access Springville Road.

LOCATION DESCRIPTION

NW Springville Road is under the jurisdiction of Multnomah County and is classified as a Rural Collector. It is a two-lane facility with a posted speed limit of 40 mph. No curbs, sidewalks, or bike lanes are provided along the length of the roadway.

The following figure shows an aerial view of the site and the immediate vicinity (Image from Google Earth).





SIGHT DISTANCE REQUIREMENTS

Section 4.500 of the Multnomah County Road Rules states that, "all new access points to roads under the County's jurisdiction must have a minimum sight distance equal to the standards in the Design and Construction Manual and AASHTO's A Policy on Geometric Design of Highways and Streets."

Referring to the Design and Construction Manual (DCM), section 2.3.7 lists requirements for "Corner Intersection Sight Distance" within Table 2.3.2. For the posted speed limit of 40 mph, the required "Corner Intersection Sight Distance" is listed as 180 feet.

It is further stated in the Design and Construction Manual that, "Where the minimum corner intersection sight distance shown in Table 2.3.2 cannot be met, the minimum sight distance should be no less than the stopping sight distance on the major street. Stopping sight distance requirements are shown in Section 2.4.1 of the Design portion of this manual." Table 2.4.1 shows that for a speed of 40 mph, the required stopping sight distance is 320 feet.

Sight distance requirements were also examined in *A Policy on Geometric Design of Highways and Streets*¹ (AASHTO Green Book). The measurements use driver's eye heights of 3.5 feet above the road for both vehicles exiting the driveway and vehicles on the main roadway with the driver's eye 15 feet behind the edge of the near-side travel lane for vehicles exiting from the site access driveway. The intersection sight distance necessary at the proposed driveway is based on the posted speed limit of NW Springville Road and represents the sight distance needed such that traffic would not have to significantly slow or stop on Springville Road to avoid conflicts with vehicles entering the roadway from the driveway.

Based on the posted speed limit of 40 mph, the required intersection sight distance is 445 feet. Stopping sight distance based on this speed and a 6% downhill grade is 333 feet. The table on the following page summarizes the sight distance requirements from both Multnomah County's Design and Construction Manual and the AASHTO Green Book.

¹ American Association of State Highway and Transportation Officials (AASHTO), *A Policy on Geometric Design of Highways and Streets*, 6th Edition, 2011.



Summary of Sight Distance Requirements

DCM Corner Intersection Sight Distance	180'
DCM Stopping Sight Distance	320'
AASHTO Intersection Sight Distance	445'
AASHTO Stopping Sight Distance	333'

SIGHT DISTANCE MEASUREMENTS

The sight distance measurements were taken in the field according to guidelines specified the AASHTO Green Book. Due to the topography next to the roadway, sight distance for the access could only be measured at the edge of pavement. Adjustments were made in the field under the assumption that the access would be built to allow the driver to see from 3.5 feet above the road edge when positioned 15 feet from behind the edge of the near-side travel lane.

Sight distance was measured in the field to be 206 feet to the east of the proposed driveway, limited by vegetation near to the access location. If the vegetation in the area is cleared with the construction of the driveway, the available sight distance would be continuous for 341 feet limited by further vegetation on the property. While the available sight distance in this direction does not meet the minimum intersection sight distance per AASHTO's guidelines for the posted 40 mph approach speed, the available sight distance will satisfy all the requirements of the Multnomah County Design and Construction Manual as well as stopping sight distance requirements in the AASHTO manual with the vegetation at the access location cleared.

Sight distance was measured to the west to be 513 feet, limited by a horizontal curve in the roadway. The available sight distance in this direction is sufficient to satisfy all requirements for intersection sight distance and stopping sight distance in both the AASHTO Green Book and the Multnomah County Design and Construction Manual.

CONCLUSION AND RECOMMENDATIONS

Based upon the detailed sight distance investigation of the proposed driveway for the property located at 12535 NW Springville Road, sufficient sight distance is attainable in both directions for the safe and efficient operation of the site access. It is recommended that the vegetation near the access be cleared to provide a minimum of 350 feet of sight distance in the eastern direction

If you have any questions about the contents of this memorandum or would like any additional information, please don't hesitate to call.

APPENDIX D



Right of Way Permits < row.permits@multco.us>

ROW Permit No. 80244

Right of Way Permits <row.permits@multco.us>

To: scott reed <scottloganreed@yahoo.com>
Cc: scott reed <stacynicolereed@yahoo.com>

Tue, May 31, 2022 at 1:46 PM

Hi Scott

Permit 80244 would have expired on October 17, 2017. ROW permits are valid for 120 days from the date of issue. I don't see a record of us being notified about the work being started or completed (see pg 1 terms, no. 2). Notification of completion per the permit provisions triggers the inspection and subsequent close out.

Furthermore, the most recent google streetview (showing April 2022 condition) indicates that while the driveway was started it was not completed per the requirements/provisions of issuance. Importantly, the driveway apron was required to be paved with asphalt 20 feet from the road surface into the driveway (permit provisions pg 5, section 15).

We will require you to apply for a new permit because:

- · the previous permit expired;
- · was not deemed complete and closed out as approved, and;
- · our forms have changed.

Please:

- complete the following <u>form</u> (complete and sign pg 1 and initial pg 6);
- provide an up to date site plan showing the driveway or confirm that the previous plans remain accurate;
- Provide an up to date certificate of insurance for the period of work in the ROW (i.e. the paving), per this
 example;

Because you will still be required to pave the apron of the driveway, we will also require the difference (\$870) of the deposit to be paid. Deposits increased from \$1000 to \$1870 instead of \$1000) in December 2020. I'll invoice the fee \$300 and additional deposit from the service authorize.net once I receive the form, certificate of instance and plan.

Further information about our permits, fees etc can be found here: https://www.multco.us/roads/road-and-bridge-permit-applications

thanks,

Graham

Transportation Planner

Right-of-Way Permits

Multnomah County Transportation Division

Bridges: 1403 SE Water Ave | Portland, Oregon 97214 | Phone: 503.988.3757 Roads: 1620 SE 190th Ave | Portland, Oregon 97233 | Phone: 503.988.5050

Please Note: Cornelius Pass Road in Multnomah County was transferred to ODOT on March 1, 2021. Any permits for encroachment, construction, or overdimensional vehicle travel must be permitted through ODOT.

ROW Website

Learn about the Transportation Development Review Process Road and Bridge Permit Applications

APPENDIX E



Right of Way Permits < row.permits@multco.us>

ROW Permit No. 80244

Right of Way Permits < row.permits@multco.us>

Tue, May 31, 2022 at 3:53 PM

To: scott reed <scottloganreed@yahoo.com>, scott reed <stacynicolereed@yahoo.com>

Hi Scott

Here's the email from 2017 with the attached permit.

thanks

Graham

Right-of-Way Permits Multnomah County Transportation Division

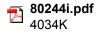
Bridges: 1403 SE Water Ave | Portland, Oregon 97214 | Phone: 503.988.3757 Roads: 1620 SE 190th Ave | Portland, Oregon 97233 | Phone: 503.988.5050

Please Note: Cornelius Pass Road in Multnomah County was transferred to ODOT on March 1, 2021. Any permits for encroachment, construction, or overdimensional vehicle travel must be permitted through ODOT.

ROW Website

Learn about the Transportation Development Review Process

Road and Bridge Permit Applications



APPENDIX F



Right of Way Permits < row.permits@multco.us>

ROW Permit No. 80244

scott reed <scottloganreed@yahoo.com>

Tue, May 31, 2022 at 7:08 PM

To: Right of Way Permits < row.permits@multco.us>

Cc: scott reed <stacynicolereed@yahoo.com>, "Garrett H. Stephenson" <gstephenson@schwabe.com>



External Sender - Be Suspicious of Attachments, Links, and Requests for Payment or Login Information.

Graham,

Thanks for the quick turn around on the copy of the previous driveway permit.

I looked back on our notes and we coordinated the start of driveway work with Eileen Cunningham (Transportation Planner). Please loop Eileen into this conversation. She allowed us to start construction of the driveway with our site grading permit in February 2018 (T1-2017-9729). We gave both Eileen and Rithy Khut notice on the start of construction.

The site plan for the driveway (Sheet C-401) shows "gravel access road/walk". No asphalt was proposed for the driveway. The Multnomah County "General Details" are included in the permit. The "Approach and Driveway Connection Surfacing" shows that "8" thick 1"-0 Base Material" (no asphalt) is allowed and that is why we included in the site plan.

Additionally, no where in the traffic study by Lancaster Engineering does it recommend the driveway be in asphalt.

We have coordinated and given notice to Eileen Cunningham on the start of construction and we have built the driveway per the approved site plan within the approved timeframe. We do not believe we have any work left to do on the driveway. The driveway has been finished for 4 years and is used daily.

Let me know a good time to give you a call to discuss further.

Thanks, Scott Reed (914) 391-6995

[Quoted text hidden] [Quoted text hidden] [Quoted text hidden]



APPENDIX G



Right of Way Permits < row.permits@multco.us>

ROW Permit No. 80244

Scott Reed <scottloganreed@yahoo.com>

Sun, Jun 5, 2022 at 8:38 AM

To: Right of Way Permits < row.permits@multco.us>

Cc: scott reed <stacynicolereed@yahoo.com>, "Garrett H. Stephenson" <gstephenson@schwabe.com>



External Sender - Be Suspicious of Attachments, Links, and Requests for Payment or Login Information.

Graham- I wanted to follow up on my email (below) from last Tuesday because I have not heard back from you. Let me know a good time to call you to discuss. Thanks, SCOTT

Scott Reed

On May 31, 2022, at 7:08 PM, scott reed <scottloganreed@yahoo.com> wrote:



APPENDIX H



Right of Way Permits < row.permits@multco.us>

ROW Permit No. 80244

Right of Way Permits < row.permits@multco.us>

Mon, Jun 6, 2022 at 9:40 AM

To: scott reed <scottloganreed@yahoo.com>

Cc: scott reed <stacynicolereed@yahoo.com>, "Garrett H. Stephenson" <gstephenson@schwabe.com>

Hi Scott

Eileen doesn't work for the County anymore. I don't have access to any communications you would have had directly with her.

Nonetheless, the terms and provisions of the permit require you, or the contractor, to contact row.permits@multco.us or call/leave a voicemail at the number specified in pages 1 (term number 2); page 2 (provision 2 A) and page 5 [provision 15 (A)2]. As I mentioned in my previous email (May 31, 2022), there is no record of this. Coordination of ROW permits after issuance is done via different people, including our inspectors. Hence the reason for the ROW permit provisions specifying where and how to make contact with the County.

To clarify: the scope of the driveway on your property and the driveway approach/apron fall to different County Divisions. The driveway on the property itself is within the scope of Land Use Planning. The driveway at the property line to where it connects to the existing road pavement of NW Springville Rd, at/within the County's ROW, is within County Transportation remit.

The site plan, which was principally drawn up for the Land Use application for the proposed house, is attached to the ROW permit to show the location of the driveway. The attached sight-distance analysis was required to demonstrate sufficient stopping-sight distance can be attained from the location of the driveway. These would have been assessed at the Transportation Planning Review stage pursuant to County Road Rules (2004 version) 4.100-4.500. It was not within the scope of Lancaster Mobley's sight distance evaluation to determine driveway apron surface materials or requirements.

Specific to the ROW permit, it was County Transportation's requirement for the apron to be paved, and this was included in miscellaneous provisions (page 5, 15 A, no.s 1, 3, 5, 6). Although not explicitly mentioned, the reason we require the paved apron is to prevent deterioration/wear and tear of County assets (i.e. road pavement of NW Springville Rd).

While the driveway has been constructed according to the approved location, the apron has not been completed per the permit provisions. Furthermore, there is no record that you informed County Transportation that the work had been complete and that inspection was required (see provisions 15 (A) 6). This would have notified our inspector to visit and determine whether the construction was completed per the terms and provisions of the permit. If our inspector had undertaken inspection, and closed out the permit, your driveway would be considered complete and the permit would remain valid.

County Transportation still requires the apron to be paved to prevent pavement deterioration on NW Springville Rd. As the previous permit has expired for the purposes of construction (see pg 1, term 3). We are unable to extend this permit, as it is outside of the 120 day window specified (pg 1, term 3), and the ROW form and Road Rules have since been updated. We require you to apply for a new permit to complete the driveway per our current requirements and have this inspected and closed out.

To apply for the new permit, please:

- complete this new ROW form with your contact details and sign the bottom left of page 1 and initial page 6;
- provide a new certificate of liability insurance for the period of paving the apron, per the endorsements of this example;
- provide a revised site plan showing the area you intend to pave per the specifications of ODOT drawing 715. We will require the apron to be paved from the pavement edge of NW Springville Rd 20 feet south towards/into the driveway on your property.

• Provide payment for the fees and deposit. An e-invoice will be issued on receipt of the application.

I trust this clarifies why permit 80244 is no longer valid and the need for the new permit.

thanks,

Graham

Transportation planner

Right-of-Way Permits Multnomah County Transportation Division

Bridges: 1403 SE Water Ave | Portland, Oregon 97214 | Phone: 503.988.3757 Roads: 1620 SE 190th Ave | Portland, Oregon 97233 | Phone: 503.988.5050

Please Note: Cornelius Pass Road in Multnomah County was transferred to ODOT on March 1, 2021. Any permits for encroachment, construction, or overdimensional vehicle travel must be permitted through ODOT.

ROW Website

Learn about the Transportation Development Review Process Road and Bridge Permit Applications