TSP OVERVIEW & DISCUSSION

BPCAC

August 10, 2022



TRANSPORTATION SYSTEM PLAN (TSP)

Goal 12, Comprehensive Land Use Plan

Transportation System Plan

- Guides land use decisions and transportation investment for 20 years
- Action/Master Plans for 5 transportation systems:








WHY UPDATE?

- Current: 2014 Transportation System Plan
- Include: Vision/projects from 2020-2040 Town Center Plan
- Funding









TSP UPDATE PROCESS

- Purpose: Update TSP to include projects from Town Center Plan
- Focus: Chapter 4, Future Needs and Improvements
- Process: Evaluate Town Center projects & select preferred alternatives
 - Citizens Advisory Committee
 - County Transportation Staff and City Staff (Planning and Public Works)
- Finished Product: 2014 Transportation System Plan, Amended in 2022
 - Plan applies to 2014-2034

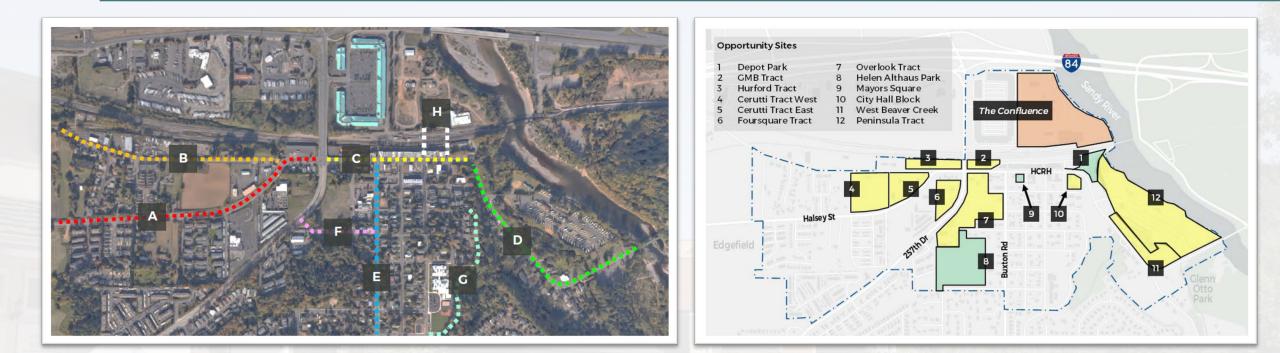


TSP TIMELINE

Date	Meeting	Торіс
Dec. 1 & Jan. 5	CAC	Introduction
Mar. 2	CAC	Tech Memo #1: Existing Conditions and Future Needs Guest presentation by Kittelson & Associates
May 4	CAC	Tech Memo #2: Alternatives Analysis Guest presentation by Kittelson & Associates
Jun. 1	CAC	Review of Draft TSP Updates (Chapter 4 redlines) Guest presentation by Kittelson & Associates
Jul. 6	CAC	Discussion & Debrief
Jul. 27	PC	Overview & Discussion
Aug. 23	Council	Briefing
Aug. 24	PC	Public Hearing Guest presentation by Kittelson & Associates
Sep. (TBD)	Council	Public Hearings Guest presentation by Kittelson & Associates



OPPORTUNITY CORRIDORS & SITES



Projects from the 2020-2040 Town Center Plan... considered for inclusion in the TSP.



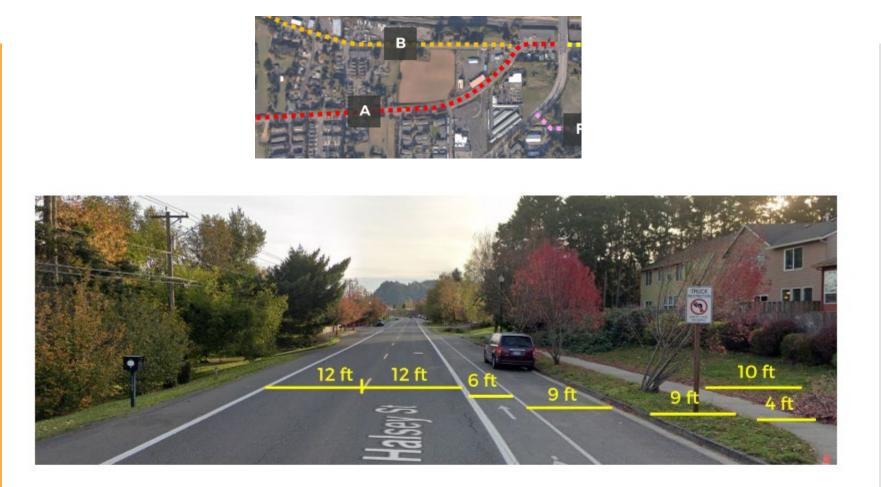
	TSP Update Needs
Corridor A – Halsey Street	 Updated P5: Construct pedestrian facilities according to the Main Streets on Halsey Plan with Planning Commission and City Council input Added B19: Construct bike facilities according to the Main Streets on Halsey Plan with Planning Commission and City Council input Updated M6: Construct facilities according to the Main Streets on Halsey Plan with Planning Commission and City Council input
Corridor C – Historic Columbia River Highway	 Added M16: Prepare a refinement plan for downtown Troutdale and consider changes to the street profile to improve mobility – Project B16 and P37 may be impacted by the refinement plan
Corridor D - E Historic Columbia River Highway	 Added P40: Install sidewalks on the east side of Historic Columbia River Highway from Depot Park to the Beaver Creek Bridge – Also widen sidewalks on the west side Added B20: Install enhanced on-street bike lanes from Depot Park to east city limits Added M17: Install traffic calming features along the Historic Columbia River Highway from Depot Park to east city limits
Corridor E – Buxton Road	 Updated B2: Install enhanced on-street bike lanes from Historic Columbia River Highway to Cherry Park Road – added to bicycle action plan Updated B3: Install on-street bike lanes from Halsey Street to the railroad underpass – added to the bicycle action plan
Corridor H – Downtown URA Connections	 Added P42: Install a bicycle-pedestrian bridge from Historic Columbia River Highway at Harlow Avenue to the Confluence Site Added M18: Construct a vehicular connection that extends Kibling Avenue and crosses the railroad tracks at-grade and continues into the Confluence site. Added M19 to "create a vehicular connection that extends Kibling Avenue and crosses the railroad tracks at-grade and continues into the Confluence site.

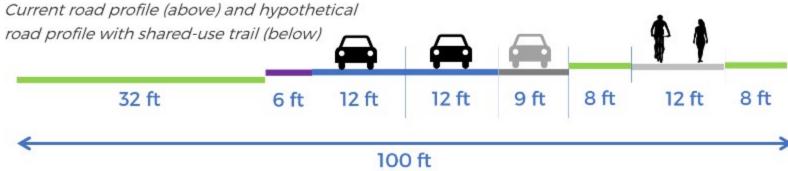


TSP Update Needs			
Site 1 – Depot Park	 Added B22: Construct a bike/transit hub at Depot Park Added M19: Install a traffic control device where E Columbia River Highway turns to the south 		
Site 6 – Four Square Tract Site 7 – Overlook Tract	 Added P43: Install a bicycle-pedestrian bridge over 257th Drive Added P44: Install a trail from Kendall Avenue at 2nd Street to Halsey Street via the 2nd Street Bridge Added B21: Install shared roadway signs on 2nd Street from Kendall Avenue to Kibling Avenue and on Kibling Avenue from 2nd Street to Historic Columbia River Highway 		
Site 11 – Beaver Creek West Tract Site 12 – Peninsula Tract	 Added P45: Install a trail from Depot Park to Glenn Otto Park on or near the west side of Beaver Creek 		
Confluence Site	 Updated project M13: "Conduct a parking study within the Troutdale Town Center – the study should include an evaluation of potential off-street parking facilities 		
Other	 Added P41: Install sidewalks on the south side of Historic Columbia River Highway from the Beavercreek Bridge to the Sandy River Bridge 		



Corridor A – Halsey Street





Corridor A – Halsey Street

2020 - 2040 Town Center Plan

- Install a continuous off-street ped-bike path
- No discussion of widening the road to three lanes

- The existing TSP projects are inconsistent with the Town Center Plan
- Action: Confirm the preferred cross-section and approach to providing multimodal facilities on Halsey Street and amend the TSP as necessary

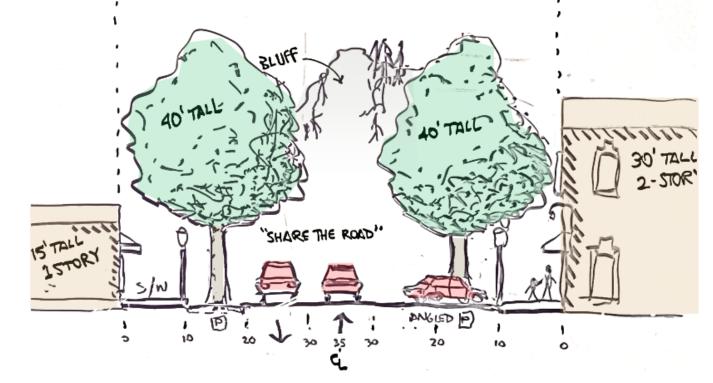
Corridor A – Halsey Street

- Updated P5: Construct pedestrian facilities according to the Main Streets on Halsey Plan
 with Planning Commission and City Council input
- Added B19: Construct bike facilities according to the Main Streets on Halsey Plan with Planning Commission and City Council input
- Updated M6: Construct facilities according to the Main Streets on Halsey Plan with Planning Commission and City Council input.



Corridor C – Historic Columbia River Highway – Downtown Segment





Corridor C – Historic Columbia River Highway – Downtown Segment

2020 - 2040 Town Center Plan

- Reduce the through travel lane width from 12 to 11 feet
- Remove dedicated on-street bicycle lanes
- Establish a parallel bicycle "greenway" on 2nd street
- Construct a bike-ped bridge spanning 257th Drive
- Install a three-way stop at Depot Park
- Extend pedestrian bump-outs to shorten crossing distances
- Increase sidewalk width where allowed
- Provide angled parking on one side of the street
- Establish loading and drop-off zones

- There are inconsistencies between some projects in the TSP and the Town Center Plan
- Action: Need to confirm the preferred cross-section on HCRH and parallel bike facilities on 2nd Street and amend the TSP as necessary

•

Corridor C – Historic Columbia River Highway Added M16: Prepare a refinement plan for downtown Troutdale and consider changes to the street profile to improve mobility – Project B16 and P37 may be impacted by the refinement plan



Corridor D – Historic Columbia River Highway - Eastside Neighborhood Segment



Corridor D – Historic Columbia River Highway - Eastside Neighborhood Segment

2020 - 2040 Town Center Plan

- Possibility for a bus pullout area that could be located at the northwest portion of the corridor closest to Downtown to provide an area for tour buses, shuttles, and standard transit to load and unload passengers
- Potential to extend an off-road path into this segment
- Conversion of overhead utilities to underground utilities

- The TSP does not include projects along this corridor
- Action: Amend the TSP to include a bus pullout area and off-road path extension to this segment

Corridor D - E Historic Columbia River Highway

- Added P40: Install sidewalks on the east side of Historic Columbia River Highway from Depot Park to the Beaver Creek Bridge – Also widen sidewalks on the west side
- Added B20: Install enhanced on-street bike lanes from Depot Park to east city limits
- Added M17: Install traffic calming features along the Historic Columbia River Highway from Depot Park to east city limits



Corridor E – Buxton Road



Corridor E – Buxton Road

2020 - 2040 Town Center Plan

• Corridor could serve as experimental street to encourage alternative transportation including electricpowered bicycles or golf carts that could help nonvehicular travelers go up (or down) Hungry Hill

- The existing TSP projects appear consistent with the Town Center Plan, with the exception that it does not address special needs for electric-powered bikes or golf carts
- Action: Confirm needs and multimodal facilities on Hungry Hill and amend the TSP as necessary

Corridor E – Buxton Road Updated B2: Install enhanced on-street bike lanes from Historic Columbia River Highway to Cherry Park Road – added to bicycle action plan



Corridor H – Downtown/ URA Connections





Corridor H – Downtown/ URA Connections

2020 - 2040 Town Center Plan

- Project identifies a bike-ped bridge that begins at the intersection of Harlow Avenue and Historic Columba River Highway, spans over the rear parking area and railroad tracks, and ends in the Confluence site
- Project identifies a vehicular connection that extends Kibling Avenue over the existing driveway to the rear parking area and crosses the railroad tracks at-grade and continues into The Confluence site


- The TSP does not include this new connection
- Action: Confirm needs and preferred locations for new connections into the Confluence site and amend the TSP as necessary

Corridor H – Downtown URA Connections

- Added P42: Install a bicycle-pedestrian bridge from Historic Columbia River Highway at Harlow Avenue to the Confluence Site
- Added M18: Construct a vehicular connection that extends Kibling Avenue and crosses the railroad tracks at-grade and continues into the Confluence site.



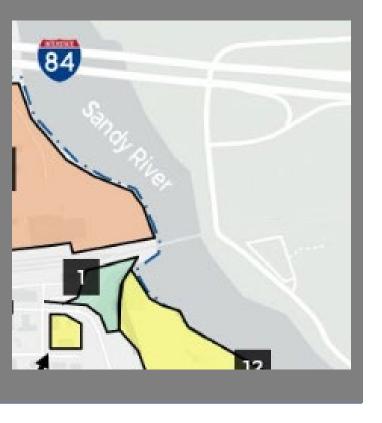
OPPORTUNITY CORRIDORS & SITES



Projects from the 2020-2040 Town Center Plan... considered for inclusion in the TSP.



Site 1 – Depot Park



2020 - 2040 Town Center Plan

- Create a bike depot (includes installing a bike hub and mobility hub)
- Construct a three-way stop intersection where E Historic Columbia River Highway (HCRH) turns at the intersection with parking lot

- Amend the TSP to include a new bike depot
- Action: Confirm need and location for bike depot
- Action: Consider alternative intersection configurations
- Action: Amend the TSP to reflect modifications at the intersection where E HCRH turns at the intersection with parking lot

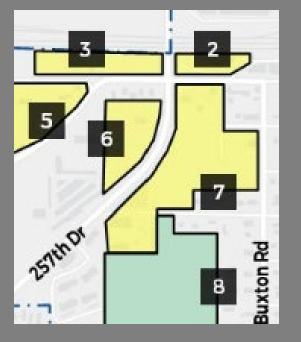
Site 1 – Depot Park

- Added B22: Construct a bike/transit hub at Depot Park
- Added M19: Install a traffic control device where E Columbia River Highway turns to the south





Site 7 – Overlook Tract



2020 - 2040 Town Center Plan

- Construct a satellite parking lot for downtown overflow, events, or commuters by transit
- Connect bike/ped bridge over 257th to Opportunity Site 6

- The TSP does not include projects at this site
- Action: Amend the TSP to include overflow parking facilities and a bike/ped bridge connection

• Added P43: Install a bicycle-pedestrian bridge over 257th Drive

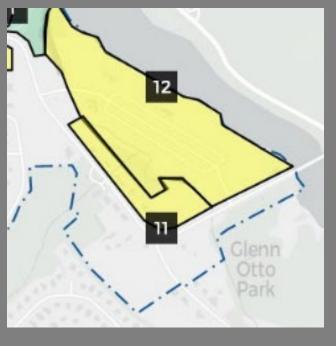
Site 6 – Four Square Tract Site 7 – Overlook Tract

- Added P44: Install a trail from Kendall Avenue at 2nd Street to Halsey Street via the 2nd Street Bridge
- Added B21: Install shared roadway signs on 2nd Street from Kendall Avenue to Kibling
 Avenue and on Kiblina Avenue from 2nd Street to Historic Columbia River Hiahwav





Site 12 – Peninsula Tract



2020 - 2040 Town Center Plan

- Create a connector park to Glenn Otto Park and the Confluence site – mile long riverfront park
- Improve existing bridge on northwest corner to allow for two-lane traffic
- Construct additional parking for Glenn Otto Park and Sugarpine Drive-In

- The TSP does not include projects at this site
- Action: Amend the TSP to include a trail, bridge improvements, and additional parking facilities

Site 11 – Beaver Creek West Tract Site 12 – Peninsula Tract

Added P45: Install a trail from Depot Park to Glenn Otto Park on or near the west side of Beaver Creek





CONFLUENCE SITE

- Trail Connections
- Parking Study





PUBLIC HEARING, AUG 24^{TH}

- Guest Presentation: Kittleson & Associates
- PC will consider recommending TSP for adoption
 - Comprehensive Plan Text Amendment
 - Type IV Land Use Decision

Public Comment

- In person/zoom:
- In writing to: <u>comdev@troutdaleoregon.gov</u>



DISCUSSION

- TSP update questions
- Favorite rides/walks in Troutdale
- Crime & multi-use trails talking points

