

Facility Pipelines

Technical Memorandum

Subject: Filtration Facility Land Use Application Pipeline Drawings **A.3 SEC Drawings**

PWB Project #s: W02229

Date: January 10, 2023

To: Dan Hogan, P.E., Project Manager

Portland Water Bureau

From: Brad Phelps, P.E., Project Manager

Jacobs



EXPIRES: 12/31/2024

Jacobs

The drawings attached to this technical memorandum (TM) were prepared in support of the City of Portland Water Bureau's Bull Run Facility Pipelines land use applications in Multnomah County. These drawings were prepared under the direction of a registered professional engineer. These drawings reflect the current status of the Facility Pipelines design, which is approximately 60% complete as of the date of this TM and are considered preliminary and are not for final construction. The drawings are subject to change have been prepared and compiled for the specific purpose of addressing conformance of the project to Multnomah County land use requirements as expressed in the Multnomah County Code.

The contents of each set of drawings are listed in the table below.

Appendix A.3, SEC Drawings			
Drawing Number	Drawing Name	Description	
LU-000	COVER SHEET	COVER SHEET	
LU-600	SEC RW-01		
	SEC-H TUNNEL PLAN	SEC-H TUNNEL PLAN	
	GRID 2, GRID 3		
LU-601	SEC RW-01 AREA		
	SEC-H RAW WATER	SEC-H RAW WATER PIPELINES PLAN	
	PIPELINES PLAN		
	GRID 1, GRID 2, GRID 3		
LU-602	SEC LH-01		
	SEC-H LUSTED HILL PLAN	SEC-H LUSTED HILL PLAN	
	GRID 15, GRID 16		
LU-603	SEC LH-01 AREA		
	SEC-H LUSTED HILL PLAN	SEC-H LUSTED HILL PLAN	
	GRID 15, GRID 16		

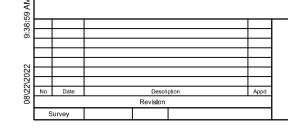


Portland Water Bureau

Bull Run Filtration Pipelines Project

LAND USE APPLICATION
APPENDIX A.3
SEC DRAWINGS

SHEET NUMBER	SHEET NAME	DESCRIPTION
SEC DRAWINGS		
1	LU-000	COVERSHEET
2	LU-600	SEC OVERLAY ZONE SEC-H TUNNEL PLAN GRID 2, GRID 3
3	LU-601	SEC OVERLAY ZONE SEC-H RAW WATER PIPELINES PLAN GRID 1, GRID 2, GRID 3
4	LU-602	SEC OVERLAY ZONE SEC-H LUSTED HILL ENLARGED PLAN GRID 16
5	LU-603	SEC OVERLAY ZONE SEC-H LUSTED HILL OVERALL PLAN GRID 16



PRELIMINARY
NOT FOR
CONSTRUCTION

| Designed By | Program Mgr | Const Mgr | Co





Date Date

Bull Run Filtration Pipelines

LAND USE APPLICATION

APPENDIX A.3

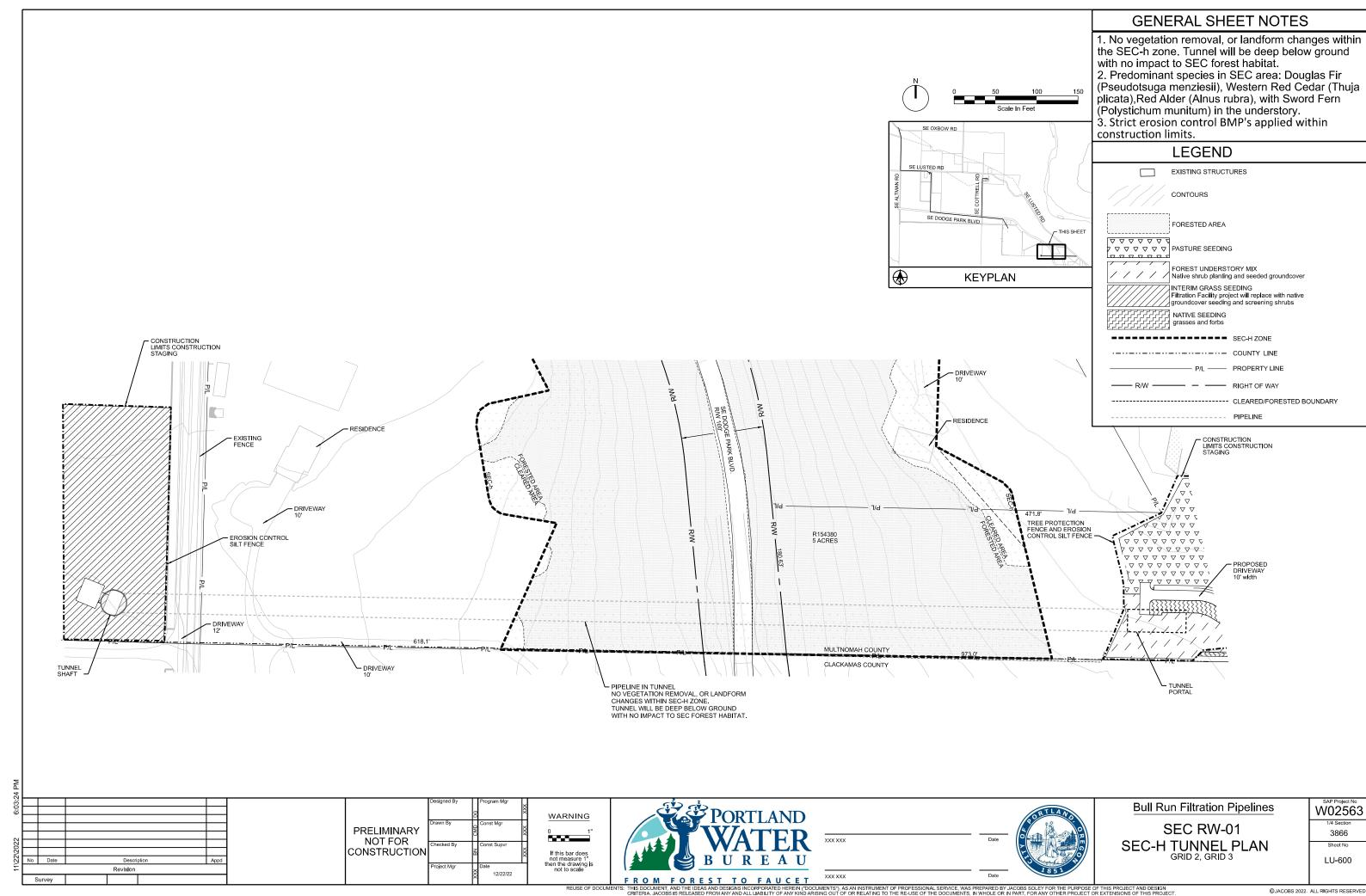
SEC DRAWINGS

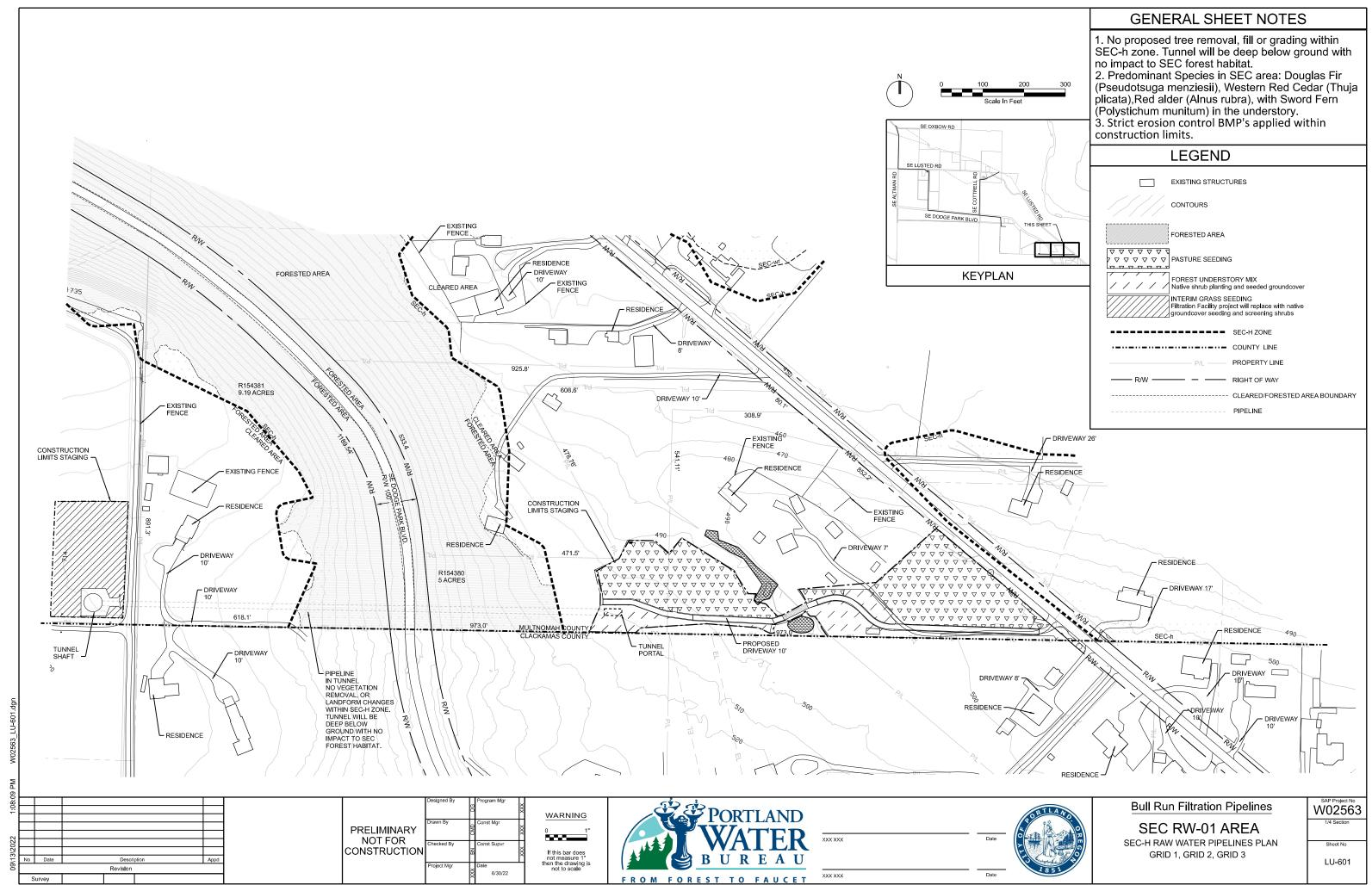
SAP Project No
W02563

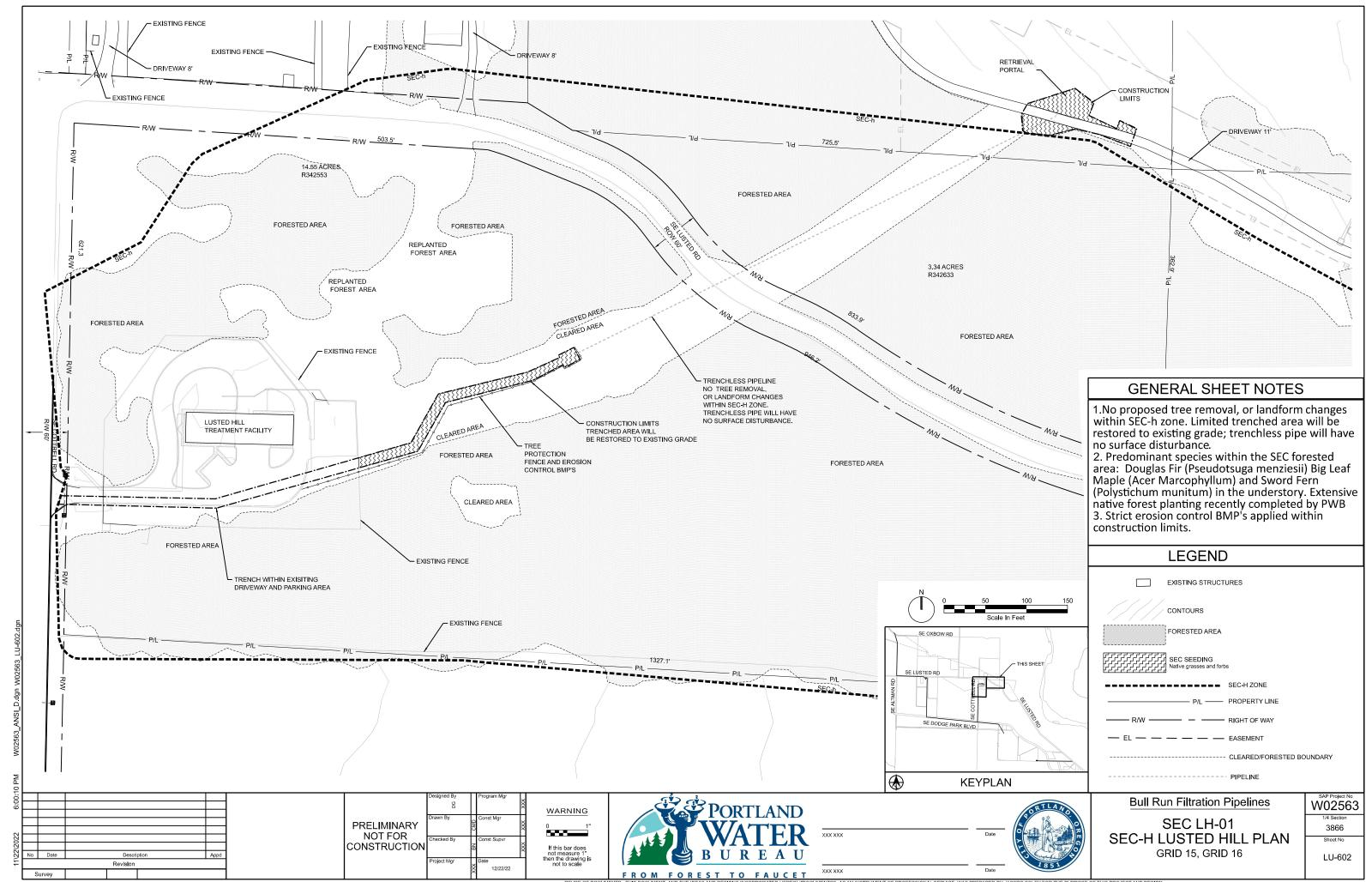
1/4 Section

Sheet No
LU-000

UMENTS: THIS DOCUMENT, AND THE IDEAS AND DESIGNS INCORPORATED HEREIN ("DOCUMENTS"), AS AN INSTRUMENT OF PROFESSIONAL SERVICE, WAS PREPARED BY JACOBS SOLEY FOR THIE PURPOSE OF THIS PROJECT AS AS AN INSTRUMENT OF PROFESSIONAL SERVICE, WAS PREPARED BY JACOBS SOLEY FOR THIE PURPOSE OF THIS PROJECT AS AS AN INSTRUMENT OF THE PURPOSE OF THIS PROJECT AS AS AN INSTRUMENT OF THE PURPOSE OF THIS PROJECT AS AS AN INSTRUMENT OF THE PURPOSE OF THIS PROJECT AS AS AN INSTRUMENT OF THE PURPOSE OF THIS PROJECT AS AS AN INSTRUMENT OF THE PURPOSE OF THIS PROJECT AS AS AN INSTRUMENT OF THE PURPOSE OF THIS PROJECT AS AS AN INSTRUMENT OF THE PURPOSE OF THIS PROJECT AS AS AN INSTRUMENT OF THE PURPOSE OF THIS PROJECT AS AS AN INSTRUMENT OF THE PURPOSE OF THIS PROJECT AS AS AN INSTRUMENT OF THE PURPOSE OF THIS PROJECT AS AS AN INSTRUMENT OF THE PURPOSE OF THIS PROJECT AS AS AN INSTRUMENT OF THE PURPOSE OF THIS PROJECT AS AS AN INSTRUMENT OF THE PURPOSE OF THIS PROJECT AS AS AN INSTRUMENT OF THE PURPOSE OF THIS PROJECT AS AS AN INSTRUMENT OF THE PURPOSE OF THIS PROJECT AS AS AN INSTRUMENT OF THE PURPOSE OF THIS PROJECT AS AS AN INSTRUMENT OF THE PURPOSE OF THIS PROJECT AS AS AN INSTRUMENT OF THE PURPOSE OF THIS PROJECT OF THIS PROJECT AS AS AN INSTRUMENT OF THE PURPOSE OF THIS PROJECT AS AS AN INSTRUMENT OF THE PURPOSE OF THIS PROJECT AS AS AS AN INSTRUMENT OF THE PURPOSE OF THIS PROJECT OF THE PURPOSE OF THIS PURPOSE OF







CLEARED AREA CLEARED AREA FORESTED AREA 3.34 ACRES R342633 CONSTRUCTION LIMITS TRENCH WITHIN CLEARED AREA TRENCHED AREA WILL BE RESTORED TO EXISTING GRADE____ FORESTED AREA EXISTING -TRENCHLESS PIPELINE NO TREE REMOVAL, OR LANDFORM CHANGES WITHIN SEC-H ZONE. TRENCHLESS PIPE WILL HAVE NO SURFACE DISTURBANCE. FORESTED AREA DRIVEWAY 8' CLEARED AREA WARNING

If this bar does not measure 1" then the drawing is not to scale

PRELIMINARY

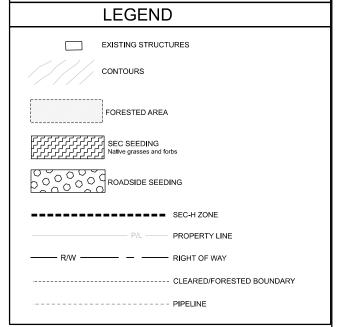
NOT FOR CONSTRUCTION

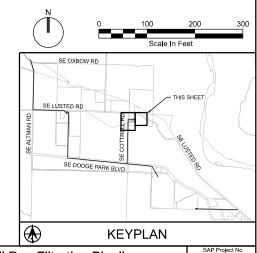
GENERAL SHEET NOTES

- 1.No proposed tree removal, fill or landform changes within SEC-h zone. Limited trenched area will be restored to existing grade; trenchless pipe will have no surface disturbance.

 2. Predominant species within the SEC: Douglas Fir (Pseudotsuga menziesii) Big Leaf Maple (Acer marcophyllum) and Sword Fern (Polystichum munitum) in the understory. Extensive native forest planting recently completed by PWB planting recently completed by PWB.

 3. Strict erosion control BMP's applied within
- construction limits.





Bull Run Filtration Pipelines

SEC LH-01 AREA SEC-H LUSTED HILL PLAN GRID 15, GRID 16

SAP Project No W02563 3866 LU-603

BUREAU