

## **Facility Pipelines**

### **Technical Memorandum**

**Subject:** Filtration Facility Land Use Application Pipeline Drawings **A.3 SEC Drawings** 

PWB Project #s: W02229

**Date:** September 23, 2022

**To:** Dan Hogan, P.E., Project Manager

Portland Water Bureau

From: Brad Phelps, P.E., Project Manager

Jacobs



The drawings attached to this technical memorandum (TM) were prepared in support of the City of Portland Water Bureau's Bull Run Facility Pipelines land use applications in Multnomah County. These drawings were prepared under the direction of a registered professional engineer. These drawings reflect the current status of the Facility Pipelines design, which is approximately 60% complete as of the date of this TM and are considered preliminary and are not for final construction. The drawings are subject to change have been prepared and compiled for the specific purpose of addressing conformance of the project to Multnomah County land use requirements as expressed in the Multnomah County Code.

The contents of each set of drawings are listed in the table below.

Appendix A.3, SEC Drawings		
<b>Drawing Number</b>	Drawing Name	Description
LU-000	COVER SHEET	COVER SHEET
LU-600	SEC RW-01	
	SEC-H TUNNEL PLAN	SEC-H TUNNEL PLAN
	GRID 2, GRID 3	
LU-601	SEC RW-01 AREA	
	SEC-H RAW WATER	SEC-H RAW WATER PIPELINES PLAN
	PIPELINES PLAN	
	GRID 1, GRID 2, GRID 3	
LU-602	SEC LH-01	
	SEC-H LUSTED HILL PLAN	SEC-H LUSTED HILL PLAN
	GRID 15, GRID 16	
LU-603	SEC LH-01 AREA	
	SEC-H LUSTED HILL PLAN	SEC-H LUSTED HILL PLAN
	GRID 15, GRID 16	




## Portland Water Bureau

# Bull Run Filtration Pipelines Project

LAND USE APPLICATION **APPENDIX A.3 SEC DRAWINGS** 

SHEET NUMBER	SHEET NAME	DESCRIPTION	
		SEC DRAWINGS	
1	LU-000	COVERSHEET	
2	LU-600	SEC OVERLAY ZONE SEC-H TUNNEL PLAN GRID 2, GRID 3	
3	LU-601	SEC OVERLAY ZONE SEC-H RAW WATER PIPELINES PLAN GRID 1, GRID 2, GRID 3	
4	LU-602	SEC OVERLAY ZONE SEC-H LUSTED HILL ENLARGED PLAN GRID 16	
5	LU-603	SEC OVERLAY ZONE SEC-H LUSTED HILL OVERALL PLAN GRID 16	

#### Exhibit A.25.a



PRELIMINARY NOT FOR CONSTRUCTION

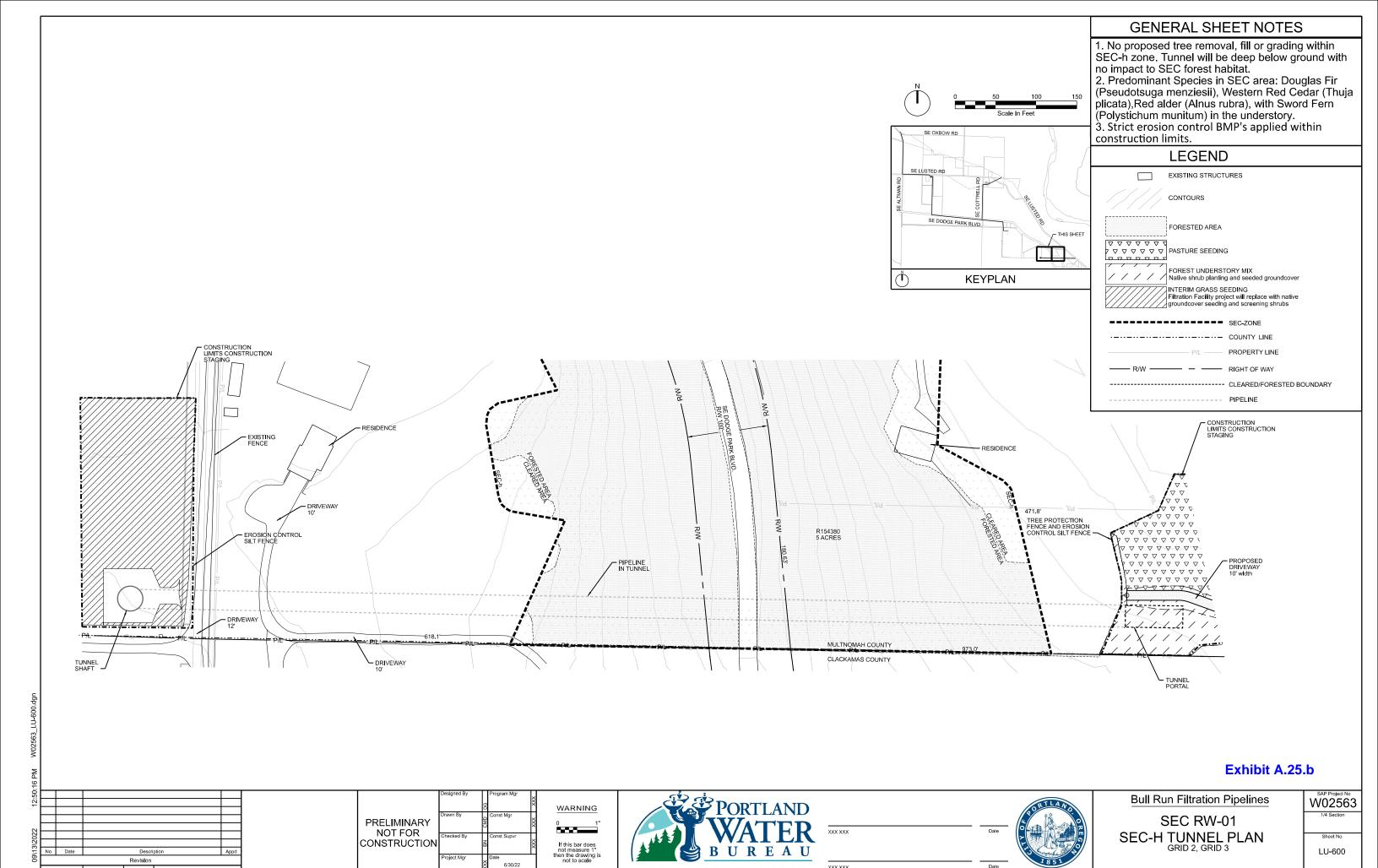


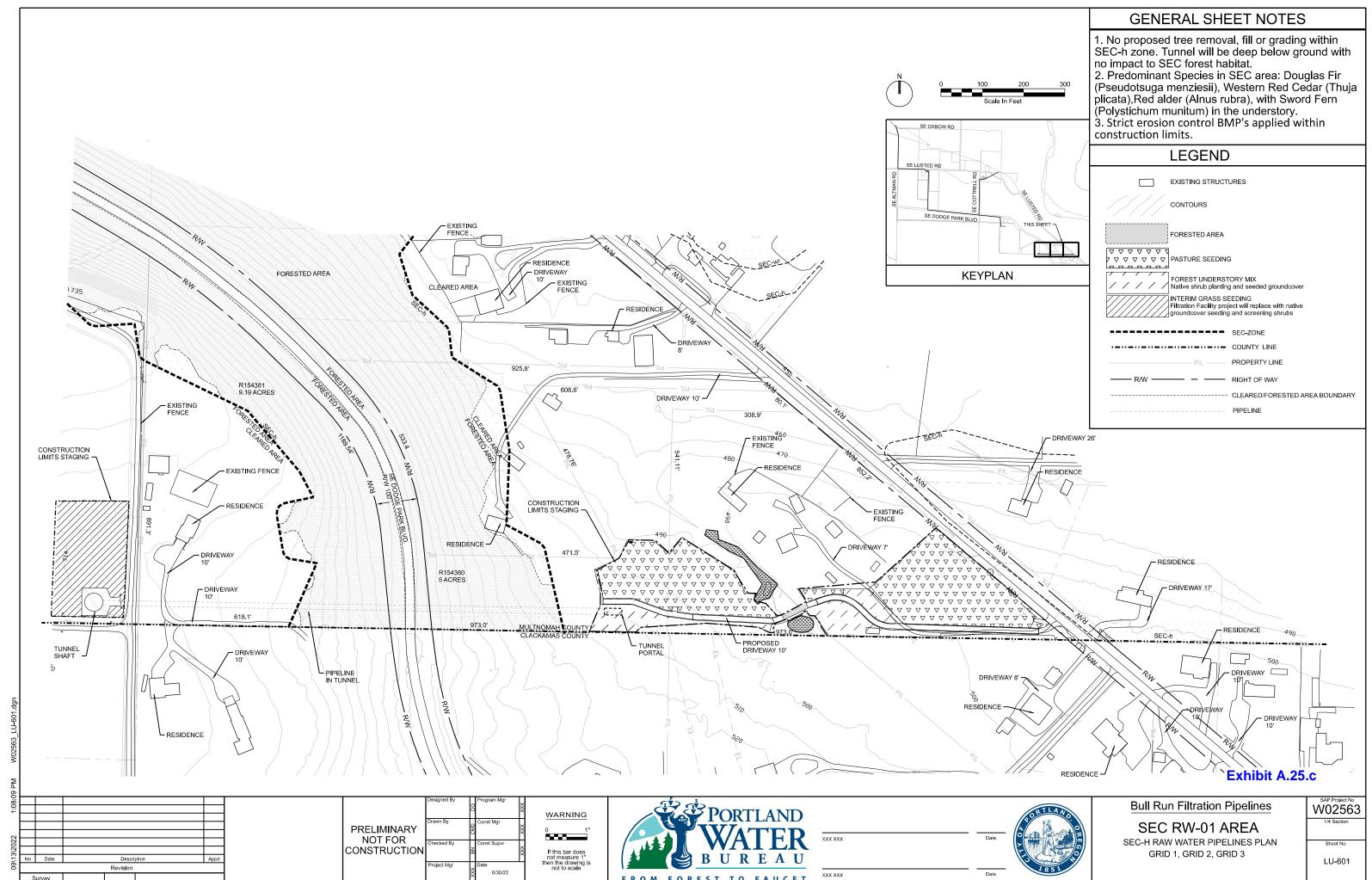


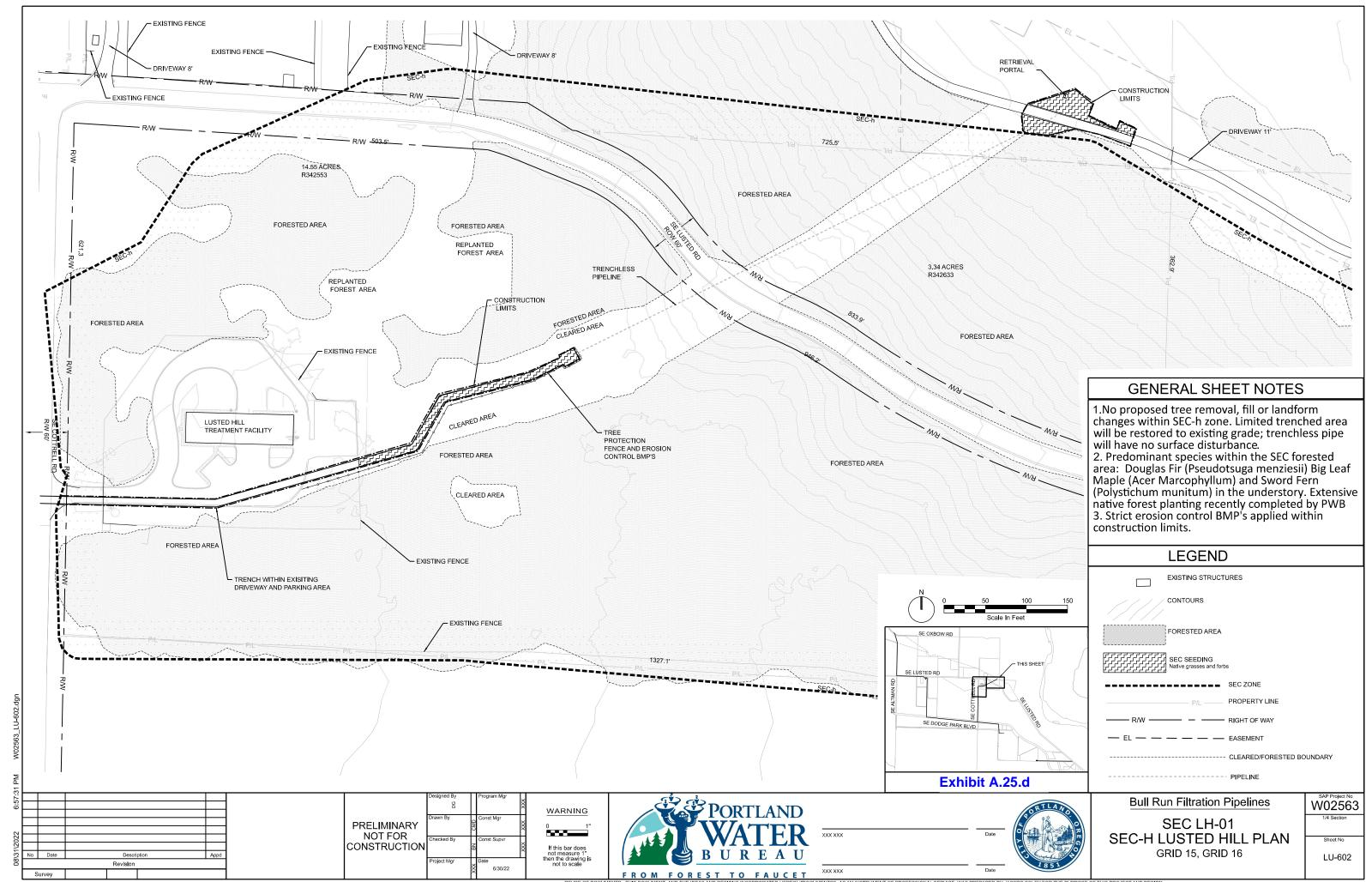
**Bull Run Filtration Pipelines** LAND USE APPLICATION **APPENDIX A.3 SEC DRAWINGS** 

SAP Project No W02563

LU-000







# CLEARED AREA FORESTED AREA 3.34 ACRES B342633 CLEARED AND REA TRENCHLESS PIPELINE CROSSI FORESTED AREA EXISTING FENCE FORESTED AREA TRENCH WITHIN EXISTING DRIVEWAY 8'

WARNING

If this bar does not measure 1" then the drawing is not to scale

**PRELIMINARY** NOT FOR

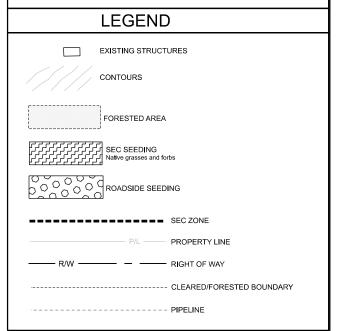
CONSTRUCTION

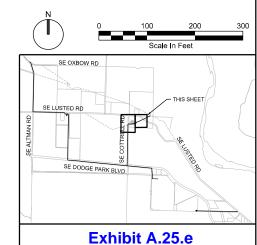
#### **GENERAL SHEET NOTES**

- 1.No proposed tree removal, fill or landform changes within SEC-h zone. Limited trenched area will be restored to existing grade; trenchless pipe will have no surface disturbance.

  2. Predominant species within the SEC: Douglas Fir (Pseudotsuga menziesii) Big Leaf Maple (Acer Marcophyllum) and Sword Fern (Polystichum munitum) in the understory. Extensive native forest planting recently completed by PWB.

  3. Strict erosion control BMP's applied within construction limits
- construction limits.





Bull Run Filtration Pipelines

SEC LH-01 AREA SEC-H LUSTED HILL PLAN GRID 15, GRID 16

SAP Project No W02563 LU-603

L

JOCUMENTS"), AS AN INSTRUMENT OF PROFESSIONAL SERVICE, WAS PREPARED BY JACOBS SOLEY FOR THE PURPOSE OF THIS PROJECT AND DESIGN
ARISING OUT OF OR RELATING TO THE RE-USE OF THE DOCUMENTS, IN WHOLE OR IN PART, FOR ANY OTHER PROJECT OR EXTENSIONS OF THIS PROJECT