

Utilities Technical Report

Multnomah County | Earthquake Ready Burnside Bridge Project

Portland, OR

January 29, 2021





Earthquake Ready Burnside Bridge Utilities Technical Report

Prepared for

Multnomah County Transportation Division – Bridges 1403 SE Water Ave Portland, OR 97214

Prepared by

HDR

1050 SW 6th Ave, Suite 1800 Portland, OR 97204 T (503) 423-3700

Casso Consulting, Inc.

4905 SW Griffith Drive, Suite 107 Beaverton, OR 97005 T (503) 350-0663

Contract# DCS-SVCSGEN-857-2019-conv HDR Project #10144814



CERTIFICATION

The technical material and data contained in this document were prepared under the supervision and direction of the undersigned, whose seal, as a professional engineer licensed to practice as such, is affixed below.

Cory Burlingame	Signature Reserved for Final Version
Prepared by Cory Burlingame	-
Sina Adams	
Checked by Tina Adams, PE (Signature Reserved for Final Version (Utilities OC)
Houther Mation	Signature Reserved for Final Version

Approved by Heather Catron (Consultant Project Manager)



Contents

Exec	utive S	Summary	ES-1
1	Introd	duction	1
	1.1	Project Location	1
	1.2	Project Purpose	1
2	Proje	ct Alternatives	3
3	Defin	itions	3
4	Lega	l Regulations and Standards	4
•	4.1	Laws, Plans, Policies, and Regulations	
		4.1.1 Federal	4 5
	4.2	Design Standards	
5	Affec	ted Environment	7
	5.1	Area of Potential Impact	
	5.2	Resource Identification and Evaluation Methods	9
		 5.2.1 Published Sources and Databases. 5.2.2 Contacts and Coordination. 5.2.3 Field Visits and Surveys. 5.2.4 Methods of Reimbursable Rights for Utilities. 	11 12
	5.3	Existing Conditions	
0		5.3.1 Comcast Cable. 5.3.2 Zayo. 5.3.3 Henkels & McCoy. 5.3.4 CenturyLink National. 5.3.5 Multnomah County Bridge Section. 5.3.6 Verizon. 5.3.7 NW Natural. 5.3.8 Oregon Department of Transportation. 5.3.9 Portland General Electric. 5.3.10 Pacific Power. 5.3.11 City of Portland. 5.3.12 CenturyLink Local. 5.3.13 AT&T Local Network Services 5.3.14 TriMet. 5.3.15 Wave Broadband. 5.3.16 Burnside Skatepark.	141415151617202121
6	•	ct Assessment Methodology and Data Sources	
	6.1 Long-Term Impact Assessment Methods		
	6.2 Short-Term Impact Assessment Methods		
	6.3	Indirect Impact Assessment Methods	
	6.4	Cumulative Impact Assessment Methods	
7	Envir	onmental Consequences	
	7.1	Introduction	24



	7.2	Pre-Ea	arthquake Impacts	25
		7.2.1	No-Build	
		7.2.2	Enhanced Retrofit	
		7.2.3 7.2.4	Replacement, Short-span	
		7.2.4	Replacement, Long-spanReplacement with Couch Extension	
	7.3	Post-F	Earthquake Impacts	
		7.3.1	No-Build Alternative	
		7.3.2	Build Alternatives	
	7.4	Const	ruction Impacts	35
		7.4.1	Without Temporary Bridge	35
		7.4.2	With Temporary Bridge	
		7.4.3	Potential Off-site Staging Areas	
	7.5		lative Effects	
		7.5.1	No-Build Alternative	
	7.0	7.5.2	Build Alternatives	
	7.6	•	liance with Laws, Regulations, and Standards	
	7.7	Concli	usion	36
8	Mitig	ation M	easures	36
9	Cont	acts and	d Coordination	39
10	Prep	arers		40
4.4	•			
11	Refe	rences.		41
			Tables	
			Tables	
Table	e 1. R	o ad ways	s within the Utility API	7
Table	e 2. Bi	uild Alte	rnative Short-Term (Construction) Impacts	27
Table	e 3. R	elocatio	n Costs	30
Table	e 4. Po	otential	Utility-Specific Mitigation and Coordination Requirements	38
Table	e 5. Ut	tility Cor	ntacts	39
		•		
			Figures	
_		•	vrea	
Figur	e 2. l	Itility AP	Pl Boundary	8



Appendix

Appendix A. NW Natural Facility Maps

Appendix B. ODOT Facility Maps

Appendix C. PGE Facility Maps

Appendix D. City of Portland Facility Maps

Appendix E. CenturyLink Local Facility Maps



Acronyms, Initialisms, and Abbreviations

API Area of Potential Impact

BAT Business Access and Transit

BES City of Portland Bureau of Environmental Services

BTS City of Portland Bureau of Technology Services

CFR Code of Federal Regulations

CSZ Cascadia Subduction Zone

DEIS Draft Environmental Impact Statement

DSL Oregon Department of State Lands

EIS environmental impact statement

EQRB Earthquake Ready Burnside Bridge

FHWA Federal Highway Administration

GIS geographic information system

I-5 Interstate 5

I-84 Interstate 84

ITS Intelligent Transportation System

LNS Local Network Services

LRT Light Rail Transit

MLK Martin Luther King, Jr.

OAR Oregon Administrative Rules

ODOT Oregon Department of Transportation

ORS Oregon Revised Statute

PBOT Portland Bureau of Transportation

PP&R Portland Parks & Recreation

PWB Portland Water Bureau

ROW right-of-way

UPRR Union Pacific Railroad

USC United States Code

USDOT U.S. Department of Transportation



Executive Summary

Existing public and private utility information was collected from known utility providers within the project limits and assessed for impacts for each project alternative. The utility impacts are similar in nature for each construction alternative; however, the Retrofit Alternative is likely to have the greatest impact on the utilities in relocations needed (temporary and permanent), associated cost, and longest duration for scheduling.

The estimated maximum reimbursable and non-reimbursable relocation costs likely are \$150 million and \$16 million, respectively, and assume all utilities within the Project Area are relocated. Based on the current design information available and assumptions, the reasonably expected reimbursable and non-reimbursable costs likely are to range from \$5.7-\$26 million and \$1.6-\$2.6 million, respectively. The variable range is dependent on which alternative is constructed, the construction of a temporary bridge, and if the Project would be able to protect the 30-inch and 42-inch sewer force mains constructed in 1953 across the Willamette River.

Impacts were assessed based on one-call survey mapping, as-built drawings, and discussions with utility providers. No subsurface investigations were conducted.



This page is intentionally left blank.



1 Introduction

As a part of the preparation of the Environmental Impact Statement (EIS) for the Earthquake Ready Burnside Bridge (EQRB) Project, this technical report has been prepared to identify and evaluate utilities within the Project's Area of Potential Impact (API).

1.1 Project Location

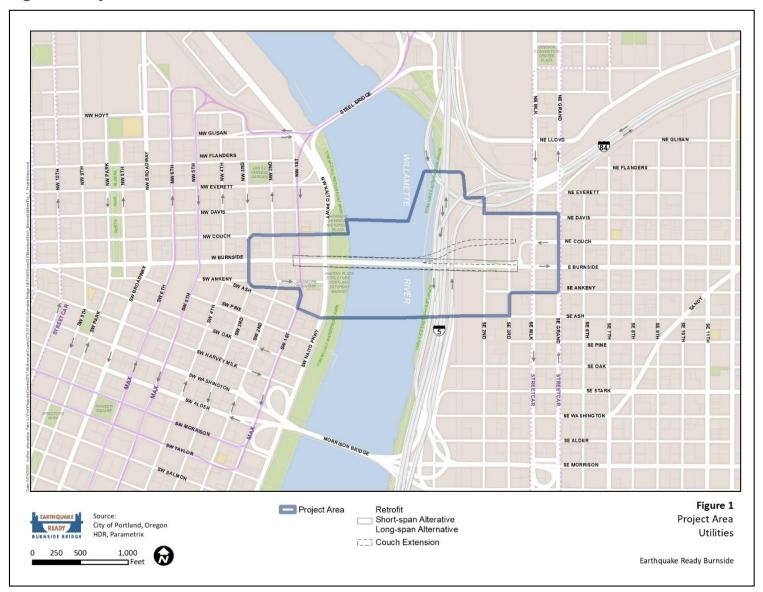
The Project Area is located within the central city of Portland. The Burnside Bridge crosses the Willamette River connecting the west and east sides of the city. The Project Area encompasses a one-block radius around the existing Burnside Bridge and W/E Burnside Street, from NW/SW 3rd Avenue on the west side of the river and NE/SE Grand Avenue on the east side. Several neighborhoods surround the area including Old Town/Chinatown, Downtown, Kerns, and Buckman. Figure 1 shows the Project Area.

1.2 Project Purpose

The primary purpose of the Project is to build a seismically resilient Burnside Street lifeline crossing over the Willamette River that will remain fully operational and accessible for vehicles and other modes of transportation following a major Cascadia Subduction Zone (CSZ) earthquake. The Burnside Bridge will provide a reliable crossing for emergency response, evacuation, and economic recovery after an earthquake. Additionally, the bridge will provide a long-term safe crossing with low-maintenance needs.



Figure 1. Project Area





2 Project Alternatives

The project alternatives are described in detail with text and graphics in the draft *EQRB* Description of Alternatives Report (Multnomah County 2021b). That report describes the alternatives' current design as well as operations and construction assumptions.

Briefly, the DEIS evaluates the No-Build Alternative and four Build Alternatives. Among the Build Alternatives there is an Enhanced Seismic Retrofit Alternative that would replace certain elements of the existing bridge and retrofit other elements. There are three Replacement Alternatives that would completely remove and replace the existing bridge. In addition, the DEIS considers options for managing traffic during construction. Nomenclature for the alternatives/options are:

- No-Build Alternative
- Build Alternatives:
 - Enhanced Seismic Retrofit (Retrofit Alternative)
 - Replacement Alternative with Short-span Approach (Short-span Alternative)
 - o Replacement Alternative with Long-span Approach (Long-span Alternative)
 - o Replacement Alternative with Couch Extension (Couch Extension Alternative)
- Construction Traffic Management Options
 - Temporary Detour Bridge Option (Temporary Bridge) includes three modal options:
 - Temporary Bridge: All modes
 - Temporary Bridge: Transit, Bicycles and Pedestrians only
 - Temporary Bridge: Bicycles and Pedestrians only
 - Without Temporary Detour Bridge Option (No Temporary Bridge)

3 Definitions

The following terminology will be used when discussing geographic areas in the EIS:

- Project Area The area within which improvements associated with the Project Alternatives would occur and the area needed to construct these improvements. The Project Area includes the area needed to construct all permanent infrastructure, including adjacent parcels where modifications are required for associated work such as utility realignments or upgrades. For the EQRB Project, the Project Area includes approximately a one-block radius around the existing Burnside Bridge and W/E Burnside Street, from NW/SW 3rd Avenue on the west side of the river and NE/SE Grand Avenue on the east side.
- Area of Potential Impact (API) This is the geographic boundary within which physical impacts to the environment could occur with the Project Alternatives. The



API is resource-specific and differs depending on the environmental topic being addressed. For all topics, the API will encompass the Project Area, and for some topics, the geographic extent of the API will be the same as that for the Project Area; for other topics (such as for transportation effects) the API will be substantially larger to account for impacts that could occur outside of the Project Area. The API for utilities is defined in Section 5.1.

Project vicinity - The environs surrounding the Project Area. The Project vicinity does not have a distinct geographic boundary but is used in general discussion to denote the larger area, inclusive of the Old Town/Chinatown, Downtown, Kerns, and Buckman neighborhoods.

The following terminology will be used that relate to the utility analysis:

- Prior right When a utility is found to have an ownership interest in the land where the utility is located, and the utility's relocation, if required, is determined to be compensable by the Project.
- Submarine Cable A cable or conduit that is laid on the ground, within a body of water.

Legal Regulations and Standards 4

Laws, Plans, Policies, and Regulations 4.1

The following subsections provide a list of federal, state, and local laws, regulations, plans, and policies that may guide or inform the assessment of utilities.

Federal 4.1.1

The following list applies to federal-aid projects with highway funding or projects that are located on the federal highway system. These documents identify the requirements for utility accommodation, and the requirements associated with utility relocation.

- Title 23 of the United States Code (23 USC), Section 109(I) Federal-aid Highways Standards
 - Section (I) addresses the accommodation of utility facilities within the right-of-way (ROW) of federal-aid highways and the criteria used to analyze eligibility
- 23 USC 123, Federal-aid Highways Relocation of Utility Facilities
- 23 CFR 645 Subpart A Utility Relocations, Adjustment, and Reimbursements
- 23 CFR 645 Subpart B Accommodation of Utilities
- 49 CFR 24, the Uniform Relocation Assistance and Real Property Acquisition Regulations for Federal and Federally Assisted Programs, Final Rule and Notice, issued by the U.S. Department of Transportation (USDOT)
 - Section 24.306 specifically to utility facility relocation and reimbursement policies and procedures



• FHWA, Program Guide, Utility Relocation and Accommodation on Federal-Aid Highway Projects, Sixth Edition. 2003

4.1.2 State

The following list applies to projects located within Oregon.

These Oregon Revised Statute (ORS) documents identify the legislation regarding eminent domain and the public acquisition of property, liability for damages, parties responsible for cost of relocations, the jurisdiction and use of streets by government agencies, the authority of the utilities within public ROW, and the ownership of roadways.

- ORS 35.510 (2017) Duties of public entities acquiring real property
 - Relocation duties of public entity; use of certain federal relocation assistance program policies
- ORS 105.760 (2017) State or county liability for damages resulting from change of grade of streets
- ORS 366.321 (2017) Expense of relocating municipal facilities payable by department; exceptions
 - Relates to expenses for relocation on state highways
- ORS 373.020 (2017) Jurisdiction over streets taken over for state highway routing through cities; effect on public utility duties
- ORS 373.130 (2017) County use of city streets as bridge approach
- ORS 374.305 to 374.330(2017) Necessity of permission to build on rights of way
- ORS 758.010 (2017) Authority to construct lines and facilities
- ORS 758.020 (2017) Joint occupancy of poles
- ORS 758.025 (2017) Relocation of utilities in highway right of way
- ORS 758.210 to 758.270 (2017) Underground electric and communication facilities
- ORS 810.010 (2017) Jurisdiction over highways

These Oregon Administrative Rules (OAR) are the requirements for utilities to maintain maps and records of their facilities, to protect underground facilities, and the rules and procedures of the Oregon Utility Notification Center:

- OAR 860-024-0005 Maps and records
- OAR 860-024-0007 Location of underground facilities
- OAR 952 Oregon Utility Notification Center

The OAR below provides the basis for implementing the Oregon Drinking Water Quality Act of 1981, to assure safe drinking water at all water systems serving the public, and to promote coordination between agencies for supervising water systems:

OAR 333-061 - Drinking Water



The manual below provides details on the related rules, laws, and utility coordination work and process during project development of state or federal-aid projects performed in Oregon:

Oregon Department of Transportation (ODOT), Oregon Utility Relocation Manual.

4.1.3 County

The following rules apply to roads and bridges where Multnomah County has jurisdiction:

- Multnomah County Road Rules, Chapter 18.000 (2018) Right-of-Way Use Permits
- Multnomah County Road Rules, Chapter 25.000 (2018) Willamette River Bridges

4.1.4 City

The following rules are for working within the City ROW, the requirements of public utilities within the City ROW, the designation of districts in Portland where overhead utilities are prohibited, and the protection of utilities during construction.

- City of Portland Code and Charter, Chapter 17.24 (2011) Permits
- City of Portland Code and Charter, Chapter 17.56 (2011) Public Utilities
- City of Portland Code and Charter, Chapter 17.60 (2011) Undergrounding Wiring **Districts**
- City of Portland Code and Charter, Chapter 17.64 (1999) Protection of City Owned Telecommunications Line and Equipment, Street Lighting and Traffic Signal Systems
- City of Portland Code and Charter, Chapter 21, Water
- City of Portland Code and Charter, Chapter 21.24, Rules and Regulations (Water)
- City of Portland Water Bureau, Guidelines for Utility Protection. 2012
- City of Portland Water Bureau, Bureau Confidentiality Policy and Procedures, 2018
- City of Portland Zoning Code 33.420.045
- City of Portland Zoning Code 33.445.320

4.2 Design Standards

Design standards that relate to the utilities analysis may include, but are not limited to the following:

- Location requirements, including longitudinal and median installations, which may differ for each road authority and each rail authority
- Separation requirements, including horizontal and vertical separations from other utilities or other features
- Cover requirements for underground utilities



5 Affected Environment

5.1 Area of Potential Impact

The API for the utilities analysis includes the Project Area and anticipated areas of construction staging. The API also includes the adjacent roadways and ROW where utility relocation is likely to occur beyond the improvement footprint. The API for the utilities analysis is shown as "Utility API" in Figure 2. Since temporary traffic control measures do not impact utilities, the portions of the Project Area that would not be permanently improved, would not be used for construction staging, and would not include utility relocation under any Project Alternative, will not be included in the utility analysis API. The stormwater, environmental mitigation sites, and offsite staging areas are still unknown, however, these sites are considered to be part of the Project Area, even if they are located outside of the Utility API boundary represented in Figure 2.

Roadways within the Utility API are listed in Table 1 as depicted on Figure 2.

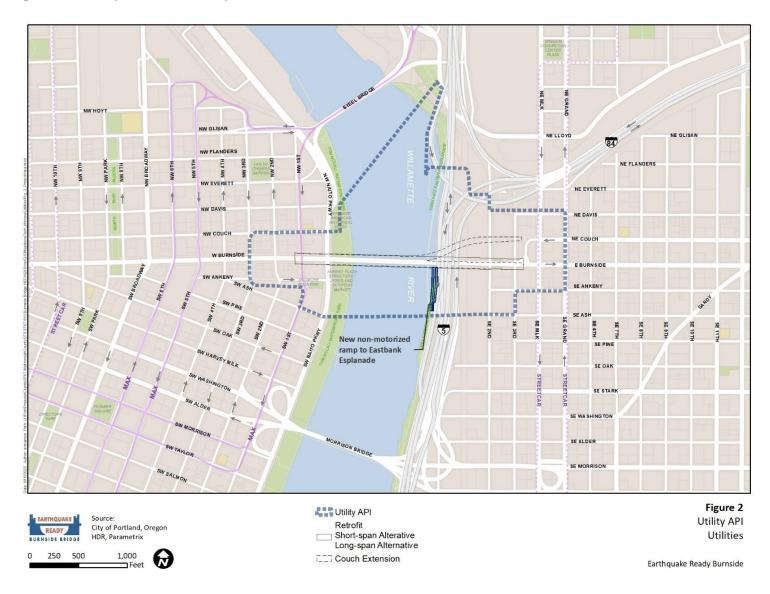
Table 1. Roadways within the Utility API

Street	From	То			
West Side					
NW Couch St	NW 3rd Ave	NW Naito Pkwy			
W Burnside St	NW 3rd Ave	Willamette River			
SW Ankeny St	SW 3rd Ave	SW Naito Pkwy			
SW Ash St	SW 1st Ave	SW Naito Pkwy			
W 3rd Ave	SW Ankeny	NW Couch St			
W 2nd Ave	SW Ankeny	NW Couch St			
W 1st Ave	SW Ash St	NW Couch St			
W Naito Pkwv	SW Ash St	NW Couch St			
East Side					
NE Davis St	NE 2nd Ave	NE Grand Ave			
NE Couch St	NE 2nd Ave	NE Grand Ave			
E Burnside St	Willamette River	E Grand Ave			
SE Ankeny St	SE 2nd Ave	SE Grand Ave			
SE Ash St	SE 2nd Ave	SE 3rd Ave			
I-5	SE Ash St	NE Flanders St			
E 2nd Ave	SE Ash St	NE Davis St			
E 3rd Ave	SE Ash St	NE Davis St			
E MLK Blvd	SE Ankeny St	NE Davis St			
E Grand Ave	SE Ankeny St	NE Davis St			

Notes: Ave = Avenue; St = Street; Pkwy = Parkway; Blvd = Boulevard



Figure 2. Utility API Boundary





5.2 Resource Identification and Evaluation Methods

5.2.1 Published Sources and Databases

The utility owners were identified by contacting the Oregon Utility Notification Center (One-call, 811, 800-332-3244) and submitting a pre-design survey, "mapping-only," ticket request for the Project Area through the online ITIC program. The identified utilities are as follows:

- Comcast Cable Communication Management (referred to as Comcast)
- Electric Lightwave, Inc. (now Zayo)
- Henkels & McCoy
- Level 3 (Now CenturyLink, referred to as CenturyLink National)
- Multnomah County Bridge Section
- MCI (now Verizon)
- NW Natural
- Oregon Department of Transportation Electrical
- Portland General Electric
- City of Portland, Bureau of Maintenance
- Pacific Power
- City of Portland, Portland Streetcar
- City of Portland
 - The "City of Portland" identification by the ITIC notification includes multiple departments:
 - Portland Water Bureau
 - Portland Bureau of Environmental Services
 - Portland Bureau of Transportation (PBOT), Signals, Street Lighting and ITS
 - Portland Bureau of Technology Services
- City of Portland, Parks & Recreation
- CenturyLink (referred to as CenturyLink Local)
- AT&T Local Network Services (referred to as AT&T LNS)
- TriMet
- Wave Broadband

¹ Ticket 19234729 dated August 22, 2019, (Oregon Utility Notification Center, 2019)



Maps provided by the utility owner from the ITIC request were collected. Maps from the following utility owners were provided:

- City of Portland, Bureau of Environmental Services (BES)
- City of Portland, Portland Water Bureau (PWB)
- City of Portland, PBOT Signals, Street Lighting and ITS
- City of Portland, Portland Parks & Recreation (PP&R)
- City of Portland, Bureau of Technology Services (BTS)
- City of Portland, Portland Streetcar
- CenturyLink Local
- CenturyLink National
- Comcast
- NW Natural
- ODOT
- PGE
- TriMet
- Verizon
- Wave Broadband
- Zayo

Record drawing maps and topographic survey gathered from Burnside Bridge Maintenance Projects were gathered and reviewed. The following documents were included:

- Burnside Br Electrical Renovations Plans (1995)
- 2016-11-01, Burnside Bridge Paint and Rehab Plans (2016)
- Survey from the Burnside Bridge Maintenance Project

Published online record and GIS mapping data were gathered, when available. The following online record data was reviewed:

- ODOT TransGIS²
- City of Portland, BES³

Online sources were researched to review the jurisdictional limits of each road authority and rail authority. ODOT's jurisdictional limits are from the east river bank to Union Pacific Railroad (UPRR) ROW, within the I-5 corridor. UPRR jurisdictional limits are along the railroad tracks located in the street grid for E 1st Street. Multnomah County has jurisdiction over the Burnside Bridge, and all bridge-related infrastructure. TriMet

² https://gis.odot.state.or.us/transGIS/

³ Portland Sewer Pipes at https://www.portlandmaps.com/advanced/?action=gallery



jurisdictional limits are along the Light Rail Transit (LRT) tracks. The City of Portland has jurisdiction over the local street network not controlled by other authorities. PP&R has jurisdiction over Tom McCall Waterfront Park and Vera Katz Eastbank Esplanade.

5.2.2 Contacts and Coordination

Contacts and coordination with utilities (public and private) are outlined below:

- Contacted the utility owners identified in the ITIC request to identify a representative for their utility. Utility contacts are listed in Section 9, Contacts and Coordination.
 - Requested record mapping from each utility owner, if not already obtained through published sources. Non-confidential maps are included in the Appendices.
- Requested confirmation of field topographic survey mapping, where base mapping information was available.
 - Survey mapping was sent to Comcast, CenturyLink Local, CenturyLink National, BES, PBOT Signals, Street Lighting and ITS, PWB, PP&R, NW Natural, ODOT, PGE, Portland Streetcar, TriMet, Verizon, and Wave Broadband.
 - Confirmation was received from CenturyLink Local, CenturyLink National,
 NW Natural, PGE, PP&R, Verizon, and Wave Broadband.
 - Comcast confirmed the mapping on the west side of the river, but the contact for the east side of the river was non-responsive.
 - Survey mapping was not sent to AT&T or Pacific Power, as they responded that they did not have facilities within the surveyed Project Area.
 - o Zayo's location is strictly confidential and will not be shared.
- Contacted utility and local agency representative personnel to request information on the following:
 - Operational constraints, including staging and phasing limitations. Utility responses are included in Section 8.
 - Maintenance and/or maintenance access constraints. No utility provided any specific information in response to this request.
 - Maximum amount of grade change that could be accommodated. No utility provided any specific information in response to this request.
 - Whether they might request bridge attachment. Utility responses are included in Section 8.
 - The ease of moving utilities. Utility responses are included in Section 8.
 - Required protection measures if impacts are trying to be avoided. Utility responses are included in Section 8.
 - Approximate duration for planning and budgeting relocations. Utility responses are included in Section 8.



- Approximate duration for relocation design. Utility responses are included in Section 8.
- Utility segments with prior property rights (prior rights) that would qualify for compensable relocation. Utility responses are summarized in Section 5.3.
- Planned expansion or improvements within the Project Area independent of Project work. No utility responded that they have planned expansion or improvements within the Project Area.
- Contacted the permit specialist for each road authority and each rail and transit authority to determine whether any utility has a compensable interest or prior right to occupy that ROW. Compensable rights are summarized in Section 5.3.
- Reviewed the jurisdictional limits of roadway and rail ROW within the Project Area and summarized in Section 5.2.1.

5.2.3 Field Visits and Surveys

A windshield survey was not conducted for the utilities analysis to view existing utility geographic data for which no information was otherwise obtained via the efforts described in Sections 5.2.1 and 5.2.2. The unknown utility locations are underground utilities, and locations cannot be verified by this method.

5.2.4 Methods of Reimbursable Rights for Utilities

A full prior rights assessment was not performed for this analysis, as it is an assessment typically performed as part of the design phase of a project. The utilities analysis indicated whether a facility appears to be within or outside an existing ROW (Section 5.3). Utilities outside the ROW and those within a rail or transit-owned ROW were assumed to have a prior right for the purposes of this analysis. Utilities owned by and within the ROW of the applicable road authority were assumed to have a prior right for the purposes of this analysis. Utilities owned by and within the rail-owned property of the applicable rail or transit authority were assumed to have a prior right.

The Project improvements include crossing a state highway. When a state highway is routed over city streets, relocation of city utilities within state ROW is compensable. Unless record mapping or easements identified in accordance with Section 5.2.1 indicated otherwise, for the purpose of this analysis the following was assumed:

- The City-compensable relocation within ODOT's ROW occurred with the initial highway construction and would not be compensable a second time.
- Utilities within mapped easements overlapping ODOT's ROW (Multnomah County, BES) would continue to have a compensable prior right.
- Utilities within UPRR ROW have a compensable right (BES, CenturyLink National, City of Portland Traffic and Lighting, and Verizon).

Relocation requests for utilities located within the UPRR ROW are required to be submitted through UPRR, and they will facilitate the relocation coordination.



5.3 Existing Conditions

Existing infrastructure data was collected through owner website access when possible, or direct contact with assigned utility representatives, when available. No subsurface investigations were conducted. The data below includes (when available) the type of utility, size, and general roadway limits of the utility's infrastructure within the Project Area.

Utilities are not obligated to respond during a planning phase. Some utilities wait for a project to have topographic base mapping performed by the Project before responding to requests for information, particularly in those cases where a utility owner cannot release its facility maps. The Oregon Utility Relocation Manual (ODOT 2018) requires verification of utility facility mapping to be performed during design. The manual further requires that in those cases where a utility has not released their facility maps prior to performing field survey, a copy of the topographic base map is provided to the utility owner. The utility owner returns the base map with corrections corresponding to their facilities at that time. As summarized in Section 5.2.2, this process was followed for the portion of the Project Area with survey available, with varying success.

5.3.1 Comcast Cable

Comcast Cable is a communication provider, with facilities that include overhead lines, underground lines, joint poles, and pedestals. The map on file was obtained from a previous project⁴, and is not of the entire Project Area. Comcast may have additional facilities within the Project Area, which are not listed below.

The underground locations listed below describe the general location of the main path location, but do not include the location of service meters, junction boxes, vaults, or other appurtenances that are part of the system.

The aerial locations listed below describe the general locations of the aerial lines, but do not include service connections, pole locations, transformers, or other appurtenances that are part of the system.

Comcast did not indicate what, if any, infrastructure is critical to their system; however, Comcast's contact for the east side of the river has been non-responsive.

- East 2nd Ave Underground conduit size not specified, from south of E Burnside St to midblock between NE Couch St and NE Davis St.
- **NE Martin Luther King (MLK) Blvd** Aerial cable on the eastern side of the road, from the southern side of E Burnside St to NE Davis St.
- NE Davis St Aerial cable on the southern side of the road, from SE 3rd Ave to east
 of NE Grand Ave.

Comcast Cable does not have any known prior rights.

⁴ Burnside St: Willamette River Bridge Painting and Rehabilitation Project, Multnomah County (2016)



5.3.2 Zayo

Zayo Group (Zayo) acquired the communication company Electric Lightwave, Inc. Zayo has facilities within the utilities API, however, their specific location is strictly confidential and no further information was provided.

Zayo does not have any known prior rights.

5.3.3 Henkels & McCov

Henkels & McCoy is a construction contractor and installs new fiber optic infrastructure for Verizon. Henkels & McCoy maintains ownership of the infrastructure until Verizon accepts the work, and ownership then is transferred to Verizon. The location of this infrastructure requires Verizon's approval for the release of the maps, which was not granted. Multnomah County provided a location and sizing description from the Multnomah County Right-of-Way Permit 83249 for Henkels & McCoy to install conduit within the Project API, which was included in the impact analysis and costs given in Section 7. The quantities and costs were summarized along with Verizon's impacts.

Henkels & McCoy does not have any known prior rights.

5.3.4 CenturyLink National

CenturyLink National is a communication provider and has overhead and underground facilities within the Project Area. CenturyLink National also rents underground facilities from other utility purveyors within the Project Area. The locations of CenturyLink National's infrastructure are not disclosed here. Any impacts to rented infrastructure will be coordinated through the owner of the facilities. The location of CenturyLink's infrastructure is deemed strictly confidential, and as a condition of providing the mapping information for the Project's consideration, public disclosure or posting on an internet site is not allowed. Generally, CenturyLink National's infrastructure is located on three of Portland's streets within the Project Area, and within the railroad ROW.

CenturyLink National's infrastructure within the railroad ROW is assumed to have prior rights.

5.3.5 Multnomah County Bridge Section

Multnomah County has a PVC waterline, 2 electrical conduits, a street light conduit, and a fiber optic conduit attached to the southern side of the Burnside Bridge. Between the two center piers, the 2 electrical conduits run along the bottom of the river (known as submarine cables).

Multnomah County's infrastructure has prior rights within the limits of Multnomah County's bridge jurisdiction for the Burnside Bridge for all bridge-related infrastructure. For the bridge approaches in City of Portland's ROW, ORS 373.1305 states that the power, dominion, and right of control over the city street for improvement and maintenance belong exclusively to the County. The County's position on the limits of the

⁵ ORS 373.130 (2017) - County use of city streets as bridge approach



bridge approach is to the nearest intersection from the point of touchdown, which is W 2nd Ave and E MLK Blvd.

5.3.6 Verizon

Verizon is a communication provider and is currently expanding their infrastructure throughout Portland and the surrounding areas. The contractor, Henkels & McCoy, is currently installing Verizon's infrastructure within the Project Area, which is further discussed under Section 5.3.3. Verizon is also currently in discussion with ODOT regarding possible locations to cross the Willamette River, one of which is along the Burnside Bridge (pers. comm., Daniel Ruiz [Verizon], September 3, 2019).

The general location of Verizon's infrastructure is as follows:

- NW 3rd Ave From W Burnside St to NW Couch St.
- **NW Couch St** From NW 3rd Ave to NW 1st Ave.
- SW 2nd Ave From SW Ash St to SW Ankeny St.
- W 1st Ave From beyond SW Ash St to beyond NW Couch St.
- UPRR ROW Within the UPRR ROW through the Project Area
- E 2nd Ave From SE Ankeny St to the gore area of the I-5/I-84 interchange
- E 3rd Ave From SE Ash St to NE Everett St.
- **SE Ankeny St** From SE 2nd Ave to SE 3rd Ave.
- NE Couch St From NE 2nd Ave to NE Grand Ave.
- NE Davis St From NE 2nd Ave to NE Grand Ave.

Verizon's infrastructure within the railroad ROW is assumed to have prior rights.

5.3.7 NW Natural

NW Natural has 1-inch to 6-5/8-inch steel and poly distribution lines throughout the Project Area, and a 20-inch high pressure transmission line within Naito Parkway. NW Natural's infrastructure also includes service lines, meters, and valves. Mains sized 6-5/8 inch and larger are more critical to NW Natural's system than the smaller mains. General locations of the distribution and transmission lines 4-1/2-inches and larger, are described below.

20-inch High-Pressure Transmission

Naito Parkway - Steel line, from SW Ash St to NW Couch St.

6-5/8-inch Distribution

- SW Ankeny St Steel line, from NW 3rd Ave to NW 2nd Ave.
- W 3rd Ave Steel line, from SW Ash St to NW Couch St.



4-1/2-inch Distribution

- NW Couch St Steel line from NW 3rd Ave to NW 1st Ave.
- SW Ankeny St Steel line from NW 3rd Ave to NW 1st Ave.
- NW 2nd Ave Steel line from W Burnside St to NW Couch St.
- NW 1st Ave Steel line from W Burnside St to NW Couch St.
- SW Ash St Steel line from SW 1st Ave to SW Naito Pkwy.
- SW Ankeny St Steel line from SW 1st Ave to SW Naito Pkwy.

NW Natural does not have any known prior rights within the Project Area.

5.3.8 Oregon Department of Transportation

ODOT is identified on the Oregon Utility Notification Center ticket. Facilities include highway-related infrastructure associated with the state-maintained traffic signals, interconnects, ramp signals, intelligent transportation, street lighting, and storm infrastructure located along the I-5 and I-84 corridors.

ODOT has a 30-inch storm pipe draining south between NE 2nd Street and NE 3rd Street, which connects to the City of Portland's system at the intersection of NE 2nd Street and E Burnside Ave.

ODOT has fiber optic communications along the western side of Naito Parkway, and conduit attached to the east side of the Eastbank Esplanade.

ODOT's infrastructure located within the state highway ROW has prior rights, except where Multnomah County owns an easement which predates the highway and ODOT's infrastructure⁶.

5.3.9 Portland General Electric

PGE is the primary power service provider within the Project Area. PGE has underground power and associated vaults, switches, meters, and other equipment throughout the City street network. PGE provides service to the adjacent buildings, street lighting, and the Burnside Bridge. PGE's aerial facilities are limited to the eastern side of NE MLK Blvd. Some of the power poles have other utilities attached to them (joint use poles) and have street lighting attached. The locations where other utilities are attached to PGE poles are covered in the respective utility sections.

PGE does not have any known prior rights for their distribution system; however, it may have reimbursable work for the maintenance or relocation of service facilities that they maintain or operate for Multnomah County and the City of Portland. Generally, the location where the owner is responsible for paying PGE begins at the service meter.

⁶ Easement to Multnomah County from Oregon and California Railroad Company dated August 18, 1924, Journal 21, Page 394



5.3.10 Pacific Power

Pacific Power (PacifiCorp) was identified on the Oregon Utility Notification Center ticket. The Pacific Power contact person stated that the Project Area is outside of their jurisdiction, and power services are solely provided by PGE within the Project Area.

5.3.11 City of Portland

Portland Water Bureau

PWB is the potable water provider within the Project Area. PWB's infrastructure includes water distribution piping varying in sizes from 4-inch to 16-inch, fire hydrants, drinking fountains, services, and fire services.

Within the Project Area, the water services are generally located on the side streets, with the exception of waterline located within the parking area under the Burnside Bridge, between W 1st Avenue and Naito Parkway.

To maintain the safety and security of the City's drinking water, PWB cannot release their maps, and deems the location of its water mains sized 12 inches and larger as strictly confidential (pers. comm., Interagency Liaison [PWB], August 29, 2019). This is in compliance with:

- Bio Terrorism Act of 2002, Public Law 107–188— Title IV—Drinking Water Security and Safety (U.S. Government Publishing Office, 2002)
 - Comply with US Bioterrorism Act which requires water providers to secure and maintain critical records as confidential
- USC, Title 42, Section 300i-2, Terrorist and other intentional acts (U.S. Government Publishing Office, 2012)
 - Comply with US Bioterrorism Act which requires water providers to secure and maintain critical records as confidential
- ORS 192.355, Public records exempt from disclosure, [ORS 192.355 (33)]
 - Exempts Public Records from disclosure for water information that is related to review or approval of programs involving the security of water

PWB's infrastructure has prior rights within the limits of City of Portland roadway jurisdiction, city parks, city owned parcels, and acquired easements.

Portland Bureau of Environmental Services

BES is the stormwater and sanitary service provider within the Project Area. BES's infrastructure includes gravity sewer and storm pipelines, gravity combined sewers, pressurized force mains, manholes, stormwater inlets, a sanitary pump station, and combined sewer overflow system.

The Ankeny pump station is located within Waterfront Park, near SW Ankeny St.

Two odor control vaults are located on the northern side of W Burnside St, within Waterfront Park. They are connected to the Ankeny wet well and Ankeny shaft on the southern side of the bridge by a 24-inch duct.



Within the Project Area, BES maintains over 16,000 feet of sewer piping, varying in size from 4 inches to 264 inches in diameter. Below are the locations of the 24-inch and larger sewer piping.

24 Inch Sewer (1,500 feet)

- W Burnside St Combined Sewer from W 3rd Ave to W Naito Pkwy
- NW 3rd Ave Combined Sewer from W Burnside St to NW Couch St
- **NE Davis St** Combined Sewer from NE 3rd Ave to NE Grand Ave
- NE 3rd Ave Combined Sewer from NE Couch St (Vacated) to NE Davis St

28 Inch Sewer (550 feet)

- SE 3rd Ave Combined Sewer from NE Couch St (Vacated) to NE Davis St
- NE 3rd Ave Combined Sewer from E Burnside St to NE Davis St

30 Inch Sewer (3,250 feet)

- Waterfront Park Force Main from SW Ankeny St to NW Couch St, constructed across the river in 1953
- E Burnside St Storm Sewer from the Willamette River to E 2nd St
- NE Davis St Combined Sewer from NE 3rd Ave to NE MLK Blvd
- SE 3rd Ave Combined Sewer from SE Ash St to E Burnside St

34 Inch Sewer (300 feet)

SE 3rd Ave - Combined Sewer from SE Ash St to SE Ankeny St

42 Inch Sewer (2,500 feet)

Waterfront Park - Force Main from SW Ankeny St to NW Couch St, constructed across the river in 1953

48 Inch Sewer (300 feet)

SW Naito Pkwy - Combined Sewer from W Burnside St to NW Couch St

54 Inch Sewer (300 feet)

SW Naito Pkwy - Combined Sewer from SW Ankeny St to W Burnside St

72 Inch Sewer (2,000 feet)

- SW Ankeny St Combined Sewer and CSO from SW Naito Pkwy to the Willamette River
- SW Naito Pkwy Combined Sewer from SW Ash St to SW Ankeny St
- NE Davis St Combined Sewer from NE 2nd Ave to NE Grand Ave
- SE Grand Ave Combined Sewer from SE Ankeny St to NE Davis St



74 Inch Sewer (100 feet)

• SW Ankeny St - CSO from SW Naito Parkway to the Willamette River

78 Inch Sewer (250 feet)

 SW Ankeny St - Combined Sewer and CSO from SW Naito Pkwy to the Willamette River

102 Inch Sewer (700 feet)

NE Davis St - NE 2nd Ave to NE Grand Ave

168 Inch Sewer (900 feet)

Waterfront Park - CSO from SW Ash St to NW Couch St

264 Inch Sewer (1,150 feet)

- SE 3rd Ave CSO from SE Ash St to NE Davis St
 - At SE Ankeny St, the CSO diverges to the west side of NE 2nd Ave, crossing E Burnside St between E 2nd Ave and E 3rd Ave

BES's infrastructure has prior rights within the limits of City of Portland roadway jurisdiction, city parks, city owned parcels, and acquired easements.

Signals, Street Lighting & ITS

City of Portland is the provider of traffic signals and street lighting on the roadways under Portland's road authority. Infrastructure includes signals, poles, lights, cabinets, underground conduit and wiring, and junction boxes.

Lighting is generally located along both sides of all streets within the Project Area. Lighting is also located on the underside of the Burnside Bridge, between W 1st Ave and Naito Parkway.

A traffic camera for viewing traffic conditions is located at the intersection of W Burnside St and SW 2nd Ave (<u>ODOT TransGIS</u>). Traffic signals are located at the following intersections:

- NE Davis St NE MLK Blvd and NE Grand Ave
- N Couch St NW 1st Ave, NW Naito Pkwy, NE MLK Blvd, and NE Grand Ave
- Burnside St W 3rd Ave, W 2nd Ave, NE Couch St, and at E MLK Blvd
- S Ankeny St SW Naito Pkwy and SE Grand Ave
- S Ash St SW 1st Ave and SW Naito Pkwy

City of Portland Traffic and Lighting has prior rights in Portland's roadways and acquired easements. The City of Portland did not provide a response to confirm where they have compensable rights. Currently, it is unknown if the lighting attached to the underside of the Burnside Bridge is eligible for reimbursement.



Portland Bureau of Transportation, Portland Streetcar

Within the Project Area, the Portland Streetcar is located on E MLK Blvd, and E Grand Ave. The facilities typically include tracks, track drainage, overhead catenary (power) lines, poles, train signals, underground conduits, communication lines, and associated cabinets and junction boxes.

The Portland Streetcar infrastructure is owned by PBOT, and therefore has reimbursable rights within the city ROW⁷.

Portland Parks & Recreation

PP&R has facilities within the Tom McCall Waterfront Park located between Naito Parkway and the harbor wall and along the Vera Katz Eastbank Esplanade. PP&R has lights attached to the underside of the Burnside Bridge and along the Vera Katz Eastbank Esplanade. PP&R underground facilities include power, sanitary sewers, stormwater facilities, potable water, natural gas, and irrigation.

PP&R has reimbursable rights within the park properties.

Portland Bureau of Technology Services

BTS has communication facilities that service government buildings, including the fire department, Ankeny Pump Station, and the University of Oregon. The underground fiber is located within Naito Parkway and E 3rd Avenue.

BTS has reimbursable rights for their facilities within the city street right-of-way and on private property where the service connections are made.

5.3.12 CenturyLink Local

CenturyLink Local is a communication provider that has underground facilities, facilities attached to the bridge, and a submarine cable located between the piers at the Bascule lift, within the Project Area. The infrastructure includes fiber optic lines, conduits, vaults, services, pull boxes, and associated equipment.

CenturyLink Local is the only franchise utility that is attached to the bridge and crosses the river. The ductbank attached to the Burnside Bridge is comprised of eight 3-inch conduits and portions that were recently replaced with four 4-inch conduits.

From SW 3rd Ave, the ductbank is along SW Ankeny St to SW Naito Pkwy, where it turns north to W Burnside St and then attaches to the northern side of the Burnside Bridge. Between the two center piers, the ductbank runs along the bottom of the river in a 6-inch steel conduit. At NE 3rd Ave, the ductbank turns south to SE Ankeny St, where the ductbank turns east, beyond the limits of the Project Area.

CenturyLink Local has additional ductbanks along the following roadways:

- **NW Couch St** NW 3rd Ave to NW Naito Pkwy
- SW Ash St SW 1st Ave to SW Naito Pkwy

⁷ PBOT owns and maintains the Portland Streetcar infrastructure. The "Portland Streetcar" entity is a non-profit that provides support for the streetcar system.



- SW 1st Ave SW Ash St to SW Ankeny St
- E Burnside St E MLK Blvd to E Grand Ave
- NE Couch Court NE 3rd Ave to NE Couch St
- E 2nd Ave SE Ankeny St to NE Couch St
- E 3rd Ave SE Ankeny St to NE Davis St
- EMLK Blvd SE Ankeny St to NE Davis St

CenturyLink Local has prior rights for the submarine cable located between Pier 2 and Pier 3⁸. CenturyLink Local currently has a temporary access easement with the Oregon Department of State Lands (DSL) that will expire on 2/29/20⁹, and they are currently in the process of negotiating with DSL for a permanent easement/permit¹⁰. The temporary access easement is for maintenance of their facilities from riverbank to riverbank and does not address rights for reimbursement.

5.3.13 AT&T Local Network Services

PIVOTAL (pivotalcomm.com) is an authorized representative that provides the engineering and management of the AT&T LNS infrastructure. PIVOTAL provided an initial response that they believe that AT&T LNS does not have facilities within the Project Area (pers. comm., David Sakamoto [PIVOTAL], September 9, 2019). During final design, PIVOTAL will review the plans to confirm that AT&T LNS does not have facilities within the Project Area.

5.3.14 TriMet

Within the Project Area, TriMet lightrail is located on W 1st Ave. The facilities for the track system typically include tracks, track drainage, overhead catenary (power) lines, poles, underground conduits and power lines, communication lines, train signals, and associated cabinets and junction boxes. The facilities for its transit stops typically include equipment and systems for purchasing fares, platform lighting, and closed circuit television systems for passenger safety. The location and details of TriMet's facilities are confidential, and will not be disclosed further in this report.

TriMet has stated that they are eligible for compensation for impacts to light rail service within the City of Portland's ROW, including costs for temporary bus shuttles¹¹ for rail closures¹². No documents have been provided, supporting this claim.

It is not currently known if TriMet has infrastructure within the Project Area that was adopted into their system from previously constructed rail. TriMet infrastructure located

⁸ Scott Miller, personal communication, October 28, 2019

⁹ State of Oregon, Department of State Lands, 2019

¹⁰ Scott Miller, personal communication, November 1, 2019

¹¹ TriMet may refer to "temporary bus shuttles" as a "bus bridge."

¹² John Griffiths, personal communication, December 17, 2019



within any City of Portland ROW that predates TriMet's construction was allowed by construction permit¹³, and would not be eligible for reimbursement.

5.3.15 Wave Broadband

Wave Broadband has aerial lines along E MLK Blvd from SE Ash St to NE Davis St, and on NE Davis St from NE 2nd Ave to NE Grand Ave, attached to PGE poles. The aerial distribution connects to underground services to 1 property location on NE Davis St between NE 2nd Ave and NE 3rd Ave, and 2 properties located along NE MLK Blvd, between E Burnside St and NE Couch St.

Wave Broadband does not have any known prior rights within the Project Area.

5.3.16 Burnside Skatepark

The Burnside Skatepark is an independently maintained and operated skateboard park located beneath the east end of the Burnside Bridge on SE 2nd Avenue on City of Portland right-of-way. The skatepark was built in 1990 without public funding and without permission from the City of Portland or Multnomah County, but has been acknowledged as an important recreation feature in the city. A non-profit was established to maintain and operate the skatepark, and to allow for the application of grants for the maintenance and expansion of the park.

Lighting was installed for the skatepark as mitigation for the loss of natural light from the construction of the "Yard" building on the northern side of the park, by the building owner, who also provides the electricity ¹⁴. There are two lights attached to the "Yard" building to the north, and two light poles on the southern side of the skatepark.

6 Impact Assessment Methodology and Data Sources

The impacts analysis addresses the direct long-term, direct short-term, indirect, and cumulative utility impacts of the Project Alternatives.

6.1 Long-Term Impact Assessment Methods

The analysis of direct long-term impacts includes the degree to which the Alternatives affect utilities at an operational level based on the following:

- Potential impacts to utility facilities due to maintenance access and maintenance depth constraints if not relocated
- Impacts to utility facilities that require a functional replacement rather than relocation
- Operational impacts

¹³ City of Portland Ordinance No. 154995, dated August 24, 1983, for the Banfield Light Rail Project Continuing Control Agreement

¹⁴ Sage Bolyard, personal communication, May 5, 2020



6.2 Short-Term Impact Assessment Methods

Short-term impacts are primarily construction-related impacts based on the following:

- Potential impacts on utility facilities due to required relocation. The analysis includes the following:
 - o Identify utilities with prior rights that qualify for compensable relocation
 - Estimate costs to relocate utilities, including costs for relocation that is the responsibility of the Project (compensable) and relocation that is the responsibility of the utility owner (non-compensable)
- Potential relocations to utility facilities to mitigate maintenance access or depth constraints
- The ease of moving or mitigating impacts to utilities

The analysis considers all known or mapped utilities within the Project Area, including those located along the river bottom. Each alternative was assessed for likely utility impacts from the bridge work, based on the current design assumption for foundation placement and assumed excavation limits for foundation work. For the Temporary Bridge, LRT station pedestrian connections, Vera Katz Eastbank Esplanade tie in location, NE 2nd Ave to NE 3rd Ave pedestrian connections, and the NE 3rd Ave reconstruction, impacts were assumed to occur for every utility within the work area until design is sufficiently detailed to show where avoidance or protection is feasible.

Impacts from stormwater and mitigation sites are not yet known and have not been evaluated.

Additional temporary impacts from staging areas, crane placement, work access, work bridges, etc., have not yet been determined.

Utility facilities that would affect a large part of the Portland metropolitan region in the event of a service disruption, and those that warrant special consideration during design, are discussed in Section 7.2.

6.3 Indirect Impact Assessment Methods

Most impacts to utilities are addressed through the direct long-term and short-term impacts analyses, but the indirect impact assessment considers other activities that may occur. The analysis of indirect impacts for utilities focuses on potential indirect effects to the Project vicinity over time, such as those related to the indirect effects of transportation and roadway upgrades in the Project Area that could incentivize further development in the Project vicinity. For example, utility providers generally forecast increases in demand for their services over time. The Project is not adding any new vehicular capacity on the bridge thus is not expected to impact the population and development patterns found in the long-range plans for the communities in the Project vicinity and indirectly alter the future demand for services.



Cumulative Impact Assessment Methods 6.4

The cumulative impacts analysis considered Project's impacts combined with other past, present, and reasonably foreseeable future actions that would have environmental impacts in the Project vicinity. Based on the list of foreseeable transportation and other development projects that are anticipated to occur in the Project vicinity within the same time frame, as well as relevant past actions that have defined the Project vicinity, a qualitative analysis of cumulative effects was conducted for utility impacts. The analysis of potential cumulative utility impacts was examined for both near-term construction effects as well as long-term operational impacts.

7 **Environmental Consequences**

7.1 Introduction

This section discusses the anticipated adverse impacts of the Project with regard to utilities for the No-Build and Build Alternatives for both pre-earthquake and postearthquake scenarios.

Utilities generally occupy existing City of Portland roadway ROW. Utility locations vary within the ROW and may occur under the pavement or above-ground where they do not impede vehicular, pedestrian, or transit traffic. City of Portland utilities located within City of Portland's ROW would require relocation and are considered compensable relocations and add to the cost of the Project. TriMet stated they are eligible for compensation of impacts to light rail service within City of Portland's ROW (see Section 5.3.14). The other utilities are allowed to be located in the City's ROW by permit and would be noncompensable relocations; all costs for such relocations would be borne by the utility owner.

Some utilities are located on private property, including those within the UPRR ROW, Portland parks, easements over vacated rights-of-way, and acquired easements. Relocation of these utilities is assumed to be compensable until a full Prior Rights assessment is performed.

As described in the EQRB Description of Alternatives Report (Multnomah County 2021b), the No-Build Alternative consists of existing conditions and other planned and funded transportation improvement projects. The specific projects applicable to the utilities analysis are the funded transportation improvement projects that occur within the geographic extents of the utility analysis API. The following projects were considered in the utility analysis:

- SW Naito Pkwy, SW Madison St to NW Couch St Reduce by one travel lane, add bi-directional bike facility. Seasonally since 2015, permanent in 2020.
- Burnside, W 4th Ave to E MLK Jr Blvd Convert a travel lane to a Business Access and Transit (BAT) lane. Complete by 2025.
- Burnside, E MLK Jr Blvd to E 12th Ave Convert a travel lane to a BAT lane. Complete by 2021.



- MLK Jr Blvd, NE Schuyler St to SE Hawthorne Blvd Convert a travel lane to a BAT lane. Complete by 2025.
- **Grand, SE Hawthorne Blvd to NE Schuyler St** Convert a travel lane to a BAT lane. Complete by 2025.
- **SE Ankeny St at MLK Jr Blvd** Install traffic signal, no changes to lanes. Complete by 2021.
- I-5 Rose Quarter Improvement Project Adding ramp-to-ramp (auxiliary lanes) and shoulders along I-5. Proposed southbound highway improvements would extend to the Morrison off-ramp at Exit 300B. Completion estimated in 2027-2028. 15

7.2 Pre-Earthquake Impacts

Utility relocation prior to and during construction may result in interruptions of service. Potential disruptions are expected to be minimal for most of the utilities, with utility providers scheduling outages to accommodate cut-overs. Temporary connections likely would be established before relocating the utility conveyances.

Short-term (construction) impacts are summarized in Table 2. The relocation quantities provided in Table 2 are estimated values and would be refined as the Project design progresses. Relocation costs are summarized in Table 3. Cost estimates for utility relocation have been requested from the utility representatives; however, estimated unit costs were not provided. Conservative relocation unit costs were assumed in order to include other utility features and appurtenances that are not quantified. The estimated relocation or adjustment costs summarized in Table 3 include engineering, temporary traffic control, and contingencies.

All utilities attached to the bridge will be affected by each alternative, regardless of the moveable span option chosen for the project ¹⁶. The utility impacts would be the same between the moveable span options.

Potential disruptions for the BES 24-inch and larger utility infrastructure listed in Section 5.3.11 and in Table 2, could pose a design challenge due to the conveyance volumes involved. Service disruptions to these facilities could affect a large part of the City of Portland metro area. Where feasible, mitigation measures would be implemented to avoid or minimize impacts to affected facilities through design modifications. The 42-inch and 30-inch sewer lines landside of the west bank sea wall require protection unless relocation is determined feasible by engineering analysis and confirmed by BES. Any required relocation of these two sewer lines riverside of the west bank sea wall is expected to warrant a complete pipe replacement from the Ankeny pump station to each pipe's outfall at NE Lloyd Blvd, on the eastern side of the river.

Each Build Alternative will require relocation of CenturyLink Local's submarine cable. The three large fiber cables on the bridge may serve Federal Aviation Administration and 911 circuits, which are critical. Because CenturyLink likely will not relocate back onto the bridge, due to the nature and duration of the relocation work, it will require at least

¹⁵ From https://www.i5rosequarter.org

¹⁶ The movable span options being considered to accommodate river traffic are a Vertical lift or Bascule.



2 years to complete the design, permitting, and construction of the relocation off the bridge.

Design features that require relocation of NW Natural's 20-inch high-pressure line should be avoided if possible. Further evaluation will be needed as the design develops, to determine if it can be protected. NW Natural will require 12 months or more to relocate the 20-inch line.

The Couch Extension Alternative may require relocation of ODOT's 30-inch storm sewer that conveys stormwater runoff from I-84 south to a BES manhole at E Burnside Street and E 2nd Avenue. The storm sewer location as it crosses Couch Street was estimated from record drawings and will need to be confirmed by survey during design.

PGE provides and maintains power to the existing bridge. The Project is responsible for the costs associated with relocating or providing power to the bridge service vaults. PGE will require 18 months for planning, budgeting, and designing relocations.

TriMet's limits of potential utility relocations are similar for each alternative, however, the construction methods for a retrofit and new construction differ in the expanse and duration of the impacts. The costs provided in Table 3 do not take into account the additional costs associated with providing a bus shuttle during work within the trackway. For the Retrofit Alternative, with No Temporary Bridge, the total time of shutdown would be approximately 8 weeks. For the Replacement Alternatives, with No Temporary Bridge, the total time of shutdown would be approximately 5 weeks. For the Retrofit Alternative, with a Temporary Bridge, the total time of shutdown would be approximately 16 weeks. For the Replacement Alternatives, with a Temporary Bridge, the total time of shutdown would be approximately 10 weeks.



Table 2. Build Alternative Short-Term (Construction) Impacts

				Falsanaad	Replacement:			Add Different Location
Utility Owner	Category	/ Portland Special	Enhanced Retrofit Potential Impact	Short-span Potential Impact	Long-span Potential Impact	Couch Extension Potential Impact	Additional with Temporary Bridge Potential Impact	
BES	Pump Station	Yes	Yes	Protect	Protect	Protect	Protect	Protect
CenturyLink Local	Underground Submarine Bridge Attachment	Yes Yes	Yes	630 FT 400 FT 1.490 FT	510 FT 400 FT 1.490 FT	510 FT 400 FT 1.490 FT	810 FT 400 FT 1.490 FT	50 FT
AT&T LNS CenturyLink National	None Communications			Unknown	Unknown	Unknown	Unknown	Unknown



				Enhanced	Replacement:			Additional with
Utility Owner	Category	Affects Portland Metro Region	Warrants Special Consideration	Retrofit Potential Impact	Short-span Potential Impact	Long-span Potential Impact	Couch Extension Potential Impact	Temporary Bridge Potential Impact
Multnomah County Bridge ¹	PVC waterline Electrical conduits Street light conduit Fiber optic conduit			AII	AII	AII	AII	AII
Comcast	Overhead Underground			300 FT	300 FT	300 FT	300 FT 370 FT	60 FT
Zayo	Unknown	Unknown	Unknown	Unknown	Unknown	Unknown	Unknown	Unknown
City of Portland Traffic & Lighting	Overhead Underground UG Fiber			50 FT 2,050 FT 600 FT	50 FT 1,160 FT 400 FT	50 FT 1,160 FT 400 FT	50 FT 2,130 FT 400 FT	
NW Natural	Service/Meter 1 IN	Yes	Yes	400 FT	2 EA	2 EA	5 EA	1 EA 100 FT
ODOT	Underground UG Fiber			100 FT 200 FT	100 FT	100 FT	100 FT	
PGE	Overhead Underground			1.660 FT	1.110 FT	1.110 FT	1.490 FT	510 FT
Portland Streetcar	Rail	Yes		None	None	None	None	None



				Enhanced	Replacement:			Additional with
Utility Owner	Category	Affects Portland Metro Region	Portland Special	Retrofit Potential Impact	Short-span Potential Impact	Long-span Potential Impact	Couch Extension Potential Impact	Temporary Bridge Potential Impact
PP&R	Electric			790 FT	790 FT	790 FT 460 FT 100 FT 110 FT	790 FT	400 FT
BTS	UG Fiber			250 FT		120 FT	120 FT	280 FT
PWB	Water Main			1,630 FT	1,500 FT	1,440 FT	1,820 FT	
TriMet	Trackwork Power Distribution Communications Fare Collection At-Grade Station	Yes	Yes	150 FT 150 FT 150 FT 4 EA 1 EA	150 FT 150 FT 2 EA 1 EA	150 FT 150 FT 2 EA 1 EA	150 FT 150 FT 2 EA 1 EA	
Verizon	Underaround			300 FT	400 FT	400 FT	400 FT	200 FT
Henkels & McCov	Underground			Unknown	Unknown	Unknown	Unknown	Unknown
Wave Broadband	Overhead Underground			Unknown Unknown	Unknown Unknown	Unknown Unknown	Unknown Unknown	Unknown Unknown



				Enhanced Retrofit Potential Impact	Replacement:			Additional with
Utility Owner	Category	Affects Portland Metro Region	Warrants Special Consideration		Short-span Potential Impact	Long-span Potential Impact	Couch Extension Potential Impact	Temporary Bridge Potential Impact
Burnside Skatepark	Lighting		Yes	100 FT				100 FT
Total Length of Relocated Utilities ⁽²⁾				19,600 FT	12,020 FT	12,050 FT	15,670 FT	4,180 FT

¹ Multnomah County was not quantified, as their relocation work is part of the Project.

Table 3. Relocation Costs

Utility Owner ⁽¹⁾	Cost	Enhanced Retrofit	Replacement, Short-span	Replacement, Long-span	Replacement with Couch Extension	Additional with Temporary Bridge
BES ⁽²⁾	Reimbursable	\$ 1,980,000	\$ 660,000	\$ 660,000	\$ 940,000	\$ 360,000
	Non-Reimbursable	\$ -	\$ -	\$ -	\$ -	\$ -
CenturyLink Local	Reimbursable	\$ 300,000	\$ 300,000	\$ 300,000	\$ 300,000	\$ -
	Non-Reimbursable	\$ 960.000	\$ 900.000	\$ 900.000	\$ 1.040.000	\$ 50.000
CenturyLink National	Reimbursable Non-Reimbursable	Unknown	Unknown	Unknown	Unknown	Unknown
Comcast	Reimbursable	\$ -	\$ -	\$ -	\$ -	\$ -
	Non-Reimbursable	\$ 70.000	\$ 70.000	\$ 70.000	\$ 240.000	\$ 30.000
Zayo	Reimbursable Non-Reimbursable	Unknown	Unknown	Unknown	Unknown	Unknown
City of Portland	Reimbursable	\$ 830,000	\$ 720,000	\$ 720,000	\$ 1,150,000	\$ -
Traffic & Lighting	Non-Reimbursable	\$ 390.000	\$ 390.000	\$ 390.000	\$ 390.000	\$ -
NW Natural	Reimbursable	\$ -	\$ -	\$ -	\$ -	\$ -
	Non-Reimbursable	\$ 200,000	\$ 140,000	\$ 240,000	\$ 380,000	\$ 90,000

² Does not include unknown impacts.



Utility Owner ⁽¹⁾	Cost	Enhanced Retrofit	Replacement, Short-span	Replacement, Long-span	Replacement with Couch Extension	Additional with Temporary Bridge
ODOT	Reimbursable	\$ -	\$ -	\$ -	\$ -	\$ -
	Non-Reimbursable	\$ 140.000	\$ 50.000	\$ 50.000	\$ 100.000	\$ -
PGE	Reimbursable	\$ 480,000	\$ 300,000	\$ 300,000	\$ 300,000	\$ 190,000
	Non-Reimbursable	\$ 270.000	\$ 210.000	\$ 210.000	\$ 380.000	\$ 50.000
Portland Streetcar	Reimbursable	\$ -	\$ -	\$ -	\$ -	\$ -
	Non-Reimbursable	\$ -	\$ -	\$ -	\$ -	\$ -
PP&R	Reimbursable	\$ 530,000	\$ 460,000	\$ 440,000	\$ 460,000	\$ 630,000
	Non-Reimbursable	\$ 200.000	\$ 200.000	\$ 200.000	\$ 200.000	\$ -
втѕ	Reimbursable	\$ 120,000	\$ -	\$ 60,000	\$ 60,000	\$ 130,000
	Non-Reimbursable	\$ -	\$ -	\$ -	\$ -	\$ -
PWB	Reimbursable	\$ 510,000	\$ 450,000	\$ 430,000	\$ 520,000	\$ -
	Non-Reimbursable	\$ -	\$ -	\$ -	\$ -	\$ -
TriMet	TBD	\$ 4,550,000	\$ 2,290,000	\$ 2,290,000	\$ 2,290,000	\$ -
	Reimbursable	\$ -	\$ -	\$ -	\$ -	\$ -
	Non-Reimbursable	\$ -	\$ -	\$ -	\$ -	\$ -
Verizon	Reimbursable	\$ -	\$ -	\$ -	\$ -	\$ -
	Non-Reimbursable	\$ 140.000	\$ 180.000	\$ 180.000	\$ 180.000	\$ 90.000
Henkels & McCoy	Reimbursable	\$ -	\$ -	\$ -	\$ -	\$ -
	Non-Reimbursable	\$ -	\$ -	\$ -	\$ -	\$ -
Wave Broadband	Reimbursable	\$ -	\$ -	\$ -	\$ -	\$ -
	Non-Reimbursable	\$ -	\$ -	\$ -	\$ -	\$ -
Burnside Skatepark	Reimbursable	\$ -	\$ -	\$ -	\$ -	\$ -
	Non-Reimbursable	\$ -	\$ -	\$ -	\$ -	\$ 50.000
Total	TBD	\$ 4,550,000	\$ 2,290,000	\$ 2,290,000	\$ 2,290,000	\$ -
	Reimbursable	\$ 4,750,000 ⁽³⁾	\$ 2,890,000	\$ 2,910,000	\$ 3,730,000	\$ 1,310,000
	Non-Reimbursable	\$ 2,370,000	\$ 2,140,000	\$ 2,240,000	\$ 2,910,000	\$ 360,000

¹ Multnomah County was not included in this evaluation, as their cost is part of the project.

² BES relocation costs include \$1,000,000 for protecting the 30-inch and 42-inch Deep Bore pipes under the river. Relocation costs for the two pipes is estimated at an additional \$15,000,000.

 $^{^3}$ \$19,630,000 if 30-inch and 42-inch Deep Bore pipes are relocated.



The conflicts quantified in Table 2 and the associated costs in Table 3, are based on the assumptions presented in Section 6.2. For comparison, if all utilities within the Project Area require relocation, with no utilities protected, it would result in a reimbursable relocation cost of \$150 million, and a non-reimbursable relocation cost of \$17 million.

The proceeding sub-sections discuss the primary differences between the alternatives and their assumed impacts.

7.2.1 No-Build

Under the No-Build Alternative, the only improvements that would occur within the utility analysis API are for the following projects as identified in Section 7.1.

SW Naito Pkwy, SW Madison St to NW Couch St - This project would reduce the roadway by one travel lane and add bi-directional bike facility. There are no direct impacts to utilities for the project on SW Naito Pkwy, as the improvement is making permanent an existing temporary condition.

Burnside, W 4th Ave to E MLK Jr Blvd; Burnside, E MLK Jr Blvd to E 12th Ave; MLK Jr Blvd, NE Schuyler St to SE Hawthorne Blvd - These four projects would convert a travel lane to a BAT lane. There are no direct impacts to utilities for these projects. Utility relocation would not be required for the change in roadway surface use.

Direct impact to utilities could occur at the remaining two projects located at SE Ankeny St and MLK Jr Blvd intersection, and along I-5. As mentioned in Section 5.1, the utility analysis API extends beyond the Project's improvement limits to include potential areas of construction staging and utility relocation.

SE Ankeny St at MLK Jr Blvd - This project would install a traffic signal, without any changes to the travel lanes. For this type of project, typical impacts to utilities are from signal pole foundations and any additional ped estrian pole foundations. There will likely be overhead impacts to the transmission power, distribution power, and communications line that may be affected by the placement of signal poles, mast arms, and lighting. Signal projects often include updating curb ramps to meet Americans with Disabilities Act standards and modifications to drainage due to grade changes, which may have additional impacts to underground utilities and Portland Streetcar infrastructure.

I-5 Rose Quarter Improvement Project - This project would add ramp-to-ramp (auxiliary) lanes and shoulders along I-5. Proposed southbound highway improvements would extend to the Morrison off-ramp at Exit 300B. The addition of an auxiliary lane and shoulder widening have the potential for affecting underground utilities, but would have to be evaluated during design to determine impacts and protection of utilities.

Additionally, unplanned actions, as occurs with private development or emergency utility maintenance, may require installation of new utilities or adjustment or relocation of existing utilities in other limited locations. There are no known planned utility relocation projects that would occur within the Project Area under the No-Build Alternative.



7.2.2 Enhanced Retrofit

Direct

As discussed in Section 7.2 and summarized in Table 2 and Table 3, the Retrofit Alternative affects more utilities than the Replacement Alternatives and has the greatest associated relocation costs. The greater impacts are mainly due to the required excavation at each bent foundation for retrofit construction work. In addition to the cost and relocation work, is the schedule impacts for the project construction and relocation work. The costs provided in Table 3 do not include costs for temporary relocations, which could be needed as the foundation work proceeds from one side of the street to another. Temporary relocations would add additional costs to the Project.

The Retrofit Alternative would demolish the Burnside Skatepark, without rebuilding, therefore there is no associated relocation cost.

Indirect

Given that the project would not change traffic capacity on the bridge, it is not expected to result in indirect land use changes that would place substantial induced demand on utilities or otherwise substantially affect utilities. However, bridge construction would require removing a relatively small area of existing buildings on parcels that will not be permanently required by the project. If these newly vacant parcels are redeveloped at higher densities, they may result in higher demand on utilities than the current uses requiring an expansion of utility infrastructure. Any increased demand would likely be small compared to existing demand in the Project Area.

7.2.3 Replacement, Short-span

Direct

As discussed in Section 7.2 and summarized in Table 2 and Table 3, the Replacement Alternatives have the least amount of impacts to the utilities and associated relocation costs. The reduction in impacts is mainly due to the ability to limit the work within the crossing streets for the foundation construction work. Temporary relocations are less likely needed compared to the Retrofit Alternative.

Compared to the Long-span Alternative, the Short-span Alternative has an additional bent within Tom McCall Waterfront Park, which would impact a waterline servicing the boat connections, and stormwater drainage.

Indirect

See Section 7.2.2 for indirect impacts.

7.2.4 Replacement, Long-span

Direct

The Long-span Alternative generally has the same impacts as the Short-span Alternative, except within Tom McCall Waterfront Park. The Long-span Alternative has



one less bent and instead has a larger foundation just east of Naito Parkway. This larger foundation would impact additional electrical, gas, and communications infrastructure than the smaller Short-span Alternative foundation at the same location.

Indirect

See Section 7.2.2 for indirect impacts.

7.2.5 Replacement with Couch Extension

Direct

As discussed in Section 7.2 and summarized in Table 2 and Table 3, the Replacement with Couch Extension Alternative has a greater amount of impacts to the utilities, and has greater associated relocation costs, compared to the Short-span and Long-span Alternatives. The increase in impacts is mainly due to the Couch Extension Alternative work and lowering NE 3rd Street. Temporary relocations are less likely needed compared to the Retrofit Alternative.

Indirect

See Section 7.2.2 for indirect impacts.

7.3 Post-Earthquake Impacts

7.3.1 No-Build Alternative

In addition to the Burnside Bridge collapsing on top of the utility infrastructure, the aging infrastructure may not be able to withstand the ground movement of a CSZ earthquake. It likely would be months before crews could make repairs.

7.3.2 **Build Alternatives**

The following post-earthquake impacts apply to all the Build Alternatives.

Direct

Existing utilities located within areas of soil improvements (associated with the Retrofit Alternative and Replacement Alternatives) could be affected by the soil's change in lateral spreading along the utility's alignment.

The utility infrastructure would be protected from the bridge collapsing on it, and the relocated utilities would have a better chance at surviving the ground movements due to newer materials, ability to consider applicable soil improvements during utility design, and updated design standards.

Indirect

With the Burnside Bridge available as the only route across the Willamette River in the downtown core, it would be easier to get crews and materials to and from both sides of the river.



7.4 Construction Impacts

7.4.1 Without Temporary Bridge

The construction impacts without the Temporary Bridge are as discussed in Section 7.2 and summarized in Table 2 and apply to all the Build Alternatives.

7.4.2 With Temporary Bridge

The Temporary Bridge construction impacts are as discussed in Section 7.2 and summarized in Table 2 and apply to all Build Alternatives. Although the temporary construction easement area would be increased with a Temporary Bridge, no differences in utility impacts are expected due to the easement size. Protection measures could be used to avoid impacts to underground facilities and light poles located at the additional easement's perimeter.

7.4.3 Potential Off-site Staging Areas

Based on the four sample sites identified, the types of impacts that could occur from off-site staging include:

- Damage to existing utility infrastructure due to stockpiling, construction loading, or movement of equipment.
- Temporary maintenance inaccessibility from burying or blocking access points with materials or equipment.

If the contractor chooses to use an off-site staging area, then the contractor would be responsible for the coordination and mitigation of utility impacts from the use of any off-site staging area. It is not expected that there would be additional local, state, and federal regulations that would apply for off-site staging areas.

7.5 Cumulative Effects

Cumulative impacts are the environmental effects that result from the incremental effect of the proposed action when added to other past, present, and reasonably foreseeable future actions, regardless of what agency or person undertakes those other actions. Cumulative impacts can result from individually minor but collectively significant actions taking place over a period of time (40 CFR 1508.7).

7.5.1 No-Build Alternative

In the event the No-Build Alternative is selected, there would not be any cumulative impacts to the utilities.

7.5.2 Build Alternatives

As indicated in the *EQRB Cumulative Impacts Approach Memo* (Multnomah County 2021a), with the possible construction of other major construction projects in the vicinity of the project such as the I-5 Rose Quarter Project, utility funding, resources, and human



power may be limited, causing delays in restoring services or performing the relocation work.

Compliance with Laws, Regulations, and Standards 7.6

The laws, regulations, and standards identified in Section 4 will be complied with in the identification and coordination of potential utility impacts by the Project. Utilities are required to acquire easements or permits from the respective road authorities, rail authorities, or property owners as needed, for the removal, installation, and maintenance of their facilities.

7.7 Conclusion

The magnitude and duration of direct impacts on utilities for short-term construction impacts would vary by the type of utility. Long-term operational impacts to the utilities are not expected. To limit potential impacts to utilities, the project would incorporate the avoidance, minimization, and mitigation recommendations of Section 8 to address identified potential impacts.

Through incorporating the avoidance, minimization, and mitigation recommendations identified in Section 8, the Short-span Alternative, Long-span Alternative, and the Couch Extension Alternative would be expected to have significantly less impact on utilities when compared to the Retrofit Alternative. It is noted that substantial impacts could occur for several utilities, but by incorporating the avoidance, minimization, and mitigation recommendations, the impacts would be similar in context and severity to other complex highway and bridge improvement projects in urban areas.

8 Mitigation Measures

This section describes potential avoidance, minimization, and mitigation measures, including utility-specific mitigation recommendations that would be implemented to minimize disturbance to system users and impacts to existing facilities during Project construction and operation.

Further investigation of utilities and confirmation of anticipated impacts would occur during the final design phases of the Project development process. Multnomah County would work with utility owners to develop plans and incorporate design and engineering controls, to either protect or relocate utility facilities within the Project Area.

Utility coordination would occur in accordance with the ODOT Oregon Utility Relocation Manual and is expected to occur early enough during the Project development process to allow new facilities to be brought on-line prior to the Project's effect on the existing facilities. The potential roles and responsibilities of the utility coordination process are briefly summarized as follows:

- Multnomah County could perform utility surveying and mapping.
- The utility owners would confirm Multnomah County's mapping of their infrastructure and identify any corrections required.



- Multnomah County could design its Project improvements, identify resultant potential
 conflicts with utilities, and provide the conflict list and notification to the utility owners,
 including public agencies.
- Multnomah County could provide updated design plans and conflict lists as the Project design progresses and coordinate with the utility owners to determine the resolution of the identified conflicts.
- The utility owners will need to address conflicts identified by the County, review the
 plans for additional conflicts not identified by the County, and address those conflicts.
 For addressing the conflicts, the utility owners may need to pothole locations, provide
 relocation design, and construct the relocation. This responsibility also would include
 obtaining permits and approvals from every applicable jurisdiction and review
 authority.
- The utility owners, including public agencies, might contract through a Utility
 Agreement to have Multnomah County perform some or all of these responsibilities.
 A Utility Agreement is required to be able to reimburse a utility owner with prior rights
 for its reimbursable expenses.¹⁷
- Multnomah County could coordinate with the utility owners to determine the timing and requirements associated with its relocation and coordinate schedule for any utility relocations that cannot occur prior to construction beginning.
- Multnomah County is required to certify that all arrangements have been made to resolve the identified utility conflicts and allow the Project improvements to proceed as identified in the construction contract. This certification is required prior to the Project bidding for construction.
- The utility owners are responsible for meeting the agreed-upon relocation timing.
- During construction, the Project contractor could work with utilities to locate their infrastructure and coordinate construction improvements with the utility relocations that occur during construction.

By following ODOT's Oregon Utility Relocation Manual (2018), there may be minimal to no disruption in service to the facility owners or users, a mitigation strategy to the otherwise substantial impacts to the utility owners. Relocation plans would be prepared and service disruptions approved by affected utility providers before construction begins. Coordination would occur with utility owners to ensure that contingency plans for management of potential utility service disruptions during construction are accommodated.

The action of relocation of utilities can result in impacts at the relocation site. During the final design phase, the relocation sites for affected utilities could be mapped and the effects of the relocation actions confirmed.

Avoiding and minimizing impacts to utilities that warrant special consideration and proactively addressing the operational constraints and design considerations listed in Table 4 is important to the success of the Project. For this Project, obtaining vertical and

¹⁷ The Utility Agreement on federal-aid projects must be executed with ODOT. Multnomah County, as a certified local agency, may perform the agreed-upon responsibilities, when and if applicable.



horizontal limits of these key underground utilities could occur early in design and the recommended actions included as part of the early design package.

Proper coordination and the use of standard construction procedures and techniques could minimize disturbance to system users and avoid damage or impacts to existing facilities that are deemed, during final design, to not require relocation or upgrades. Typically, new facilities such as poles or ducts are installed, and then service is switched over to the new facilities, thereby minimizing any disruption of service to the utility users.

Facilities within the UPRR ROW likely would require coordination with UPRR for locating and surveying utilities, as well as relocation permitting and construction. Time should be allowed in the Project schedule to accommodate UPRR's schedule and review requirements.

Designers and contractors could be required to develop construction sequence plans and coordinate schedules for utility work to minimize potential disruptions. The contractor and each utility could be required to comply with coordinated and agreed-upon notifications and time requirements for sequencing construction. The plans and coordination could also allow for ample advance notice when service disruptions are unavoidable, consistent with utility owner policies. The contractor could be required to have utilities accessible during construction.

If the Project incorporates phasing the improvements, direct impacts to utilities could be reduced by minimizing the multiple relocations of the same utility segment. This could be accomplished through design and planning.

Table 4. Potential Utility-Specific Mitigation and Coordination Requirements

Utility Owner	Operational Constraints	Ease of Relocating	Protection Measures	Time for Planning, Budgeting, Designing, Relocating
Comcast	N/A	N/A	N/A	10 Weeks
CenturyLink Local	Require 24/7 access to vaults and hatches for bridge.	~ Conduits on bridge can move laterally. ~ 1'-2' in roadway.	12" separation.	~ 1 year for roadway. ~ 2.5 years for submarine cable.
NW Natural	Shutdown large diameter lines during warm months.	N/A	~ 30" of cover. ~ 1' separation. ~ Watchpersonneeded for excavations within 10' of high-pressure.	~ 2-5 months for small mains. ~ 12+ Months for large mains.
PGE	24/7 access to vaults.	N/A	9' excavation clearance from poles.	18 months.
PP&R	Need to maintain maintenance access to control panel bank on north side of bridge.	Depends on utilities impacted.	N/A	12+ months for planning.



Utility Owner	Operational Constraints	Ease of Relocating	Protection Measures	Time for Planning, Budgeting, Designing, Relocating
TriMet	~ TriMet to participate in contractor selection for LRT's overhead power work. ~ Utility locates are not completed through OneCall, schedule through TriMet.	N/A	~ 10-foot clearance of overhead wires. ~ 10-feet from track centerline for excavation. ~ 6-inch clearance to conduits. ~ Protect rails with rubber mats/timbers.	1 year for shutdowns.
Wave Broadband	Attached to PGE joint use poles	Dependent upon PGE	N/A	6 months, in addition to PGE's relocation schedule.

9 Contacts and Coordination

Table 5. Utility Contacts

Entity/Agency	Name	Email	Phone
Comcast	Leroy Soumokil Richard Maroney	<u>Leroy Soumokil@comcast.com</u> Richard_Maroney@comcast.com	(971) 801-5723 (971) 801-5695
Zavo	Joseph Kleinsasser	ioseph.kleinsasser@zavo.com	(360) 524-7928
Henkels & McCov	David Galvan	DGalvan@Henkels.com	503-577-2051
CenturyLink National	Kendall Williams-Zetina Proiect#: 161871 OR	kendall.zetina@centurylink.com	(918) 547-0547
Multnomah County Bridge Section	Megan Neill	Megan.neill@multco.us	503-360-6222
Verizon	Daniel Ruiz	Daniel.Ruiz@VerizonWireless.com	503-350-3251
NW Natural	Jeremy Lorence Jodi Wriaht	<u>Jeremy.Lorence@nwnatural.com</u> Jodi.Wright@nwnatural.com	503-226-4211
ODOT	Justin Brandon	Justin.A.Brandon@odot.state.or.us	503-731-3137
PGE	Brvan Handartner	Brvan.Hangartner@pgn.com	503-963-6988
Pacific Power	Alisa Dunlap	Alisa.Dunlap@pacificorp.com	503-813-6756
City of Portland, Portland Streetcar	Erick Moe	Erick.Moe@portlandoregon.gov	503-823-2199
Portland Streetcar	Andrew Plambeck	Andrew.Plambeck@portlandstreetcar.org	503-222-4200
City of Portland, PWB	Cherri Warnke, Interagency Liaison	Cherri.warnke@portlandoregon.gov	503-823-6036
City of Portland, PBOT Signals, Street Lighting & ITS	Tanna Hiatt	tanna.hiatt@portlandoregon.gov	503-823-6341



Table 5. Utility Contacts

Entity/Agency	Name	Email	Phone
City of Portland, BES	Kevin Kimble	Kevin.Kimble@portlandoregon.gov	
City of Portland, PP&R	Sandra Burtzos	Sandra.Burtzos@portlandoregon.gov	503-823-5594
CenturyLink Local	Scott Miller	Scott.Miller4@CenturyLink.com	503-242-4144
AT&T LNS (PIVOTAL)	David Sakamoto	dsakamoto@pivotalcomm.com	(360) 882-4268
TriMet	John Griffiths	GriffitJ@trimet.ora	
Wave Broadband	Jeff McConville	imcconville@wavebroadband.com	503-318-9804
Burnside Skatepark	Sage Bolyard	sagebolyard@yahoo.com	503-341-7963

10 Preparers

Name	Professional Affiliation	Education	Years of Experience
Cory Burlingame, PE	Casso Consulting, Inc.	B.S. Engineering	12
Tina Adams, PE	Casso Consulting, Inc.	B.S. Engineering	23



11 References

DSL (Oregon Department of State Lands)

2019 Short Term Access Agreement, Waterway, 60411-AA

Multnomah County

2021a EQRB Cumulative Impacts Approach Memo. https://multco.us/earthquake-ready-burnside-bridge/project-library

2021b EQRB Description of Alternatives Report. https://multco.us/earthquake-ready-burnside-bridge/project-library

ODOT (Oregon Department of Transportation)

Oregon Utility Relocation Manual. Salem, Oregon, United States of America. Retrieved from Oregon Department of Transportation August 2018: https://www.oregon.gov/ODOT/ROW/Docs_Utilities/Utility-Relocation-Manual.pdf

ODOT TransGIS

2019 Accessed from https://gis.odot.state.or.us/transGIS

Oregon Utility Notification Center

2019 "Search and Status." One Call Concepts. Original Call Date 08/22/19.

Accessed September 12, 2019:

http://www.managetickets.com/morecApp/ticketSearchAndStatusSelector.jsp?db=mo

PortlandMaps:

2019 Location (-13655715.731829818, 5704238.678266131). May 23, 2019. Accessed from https://www.portlandmaps.com/detail/sewer/-13655715.731829818 5704238.678266131 xy

U.S. Government Publishing Office

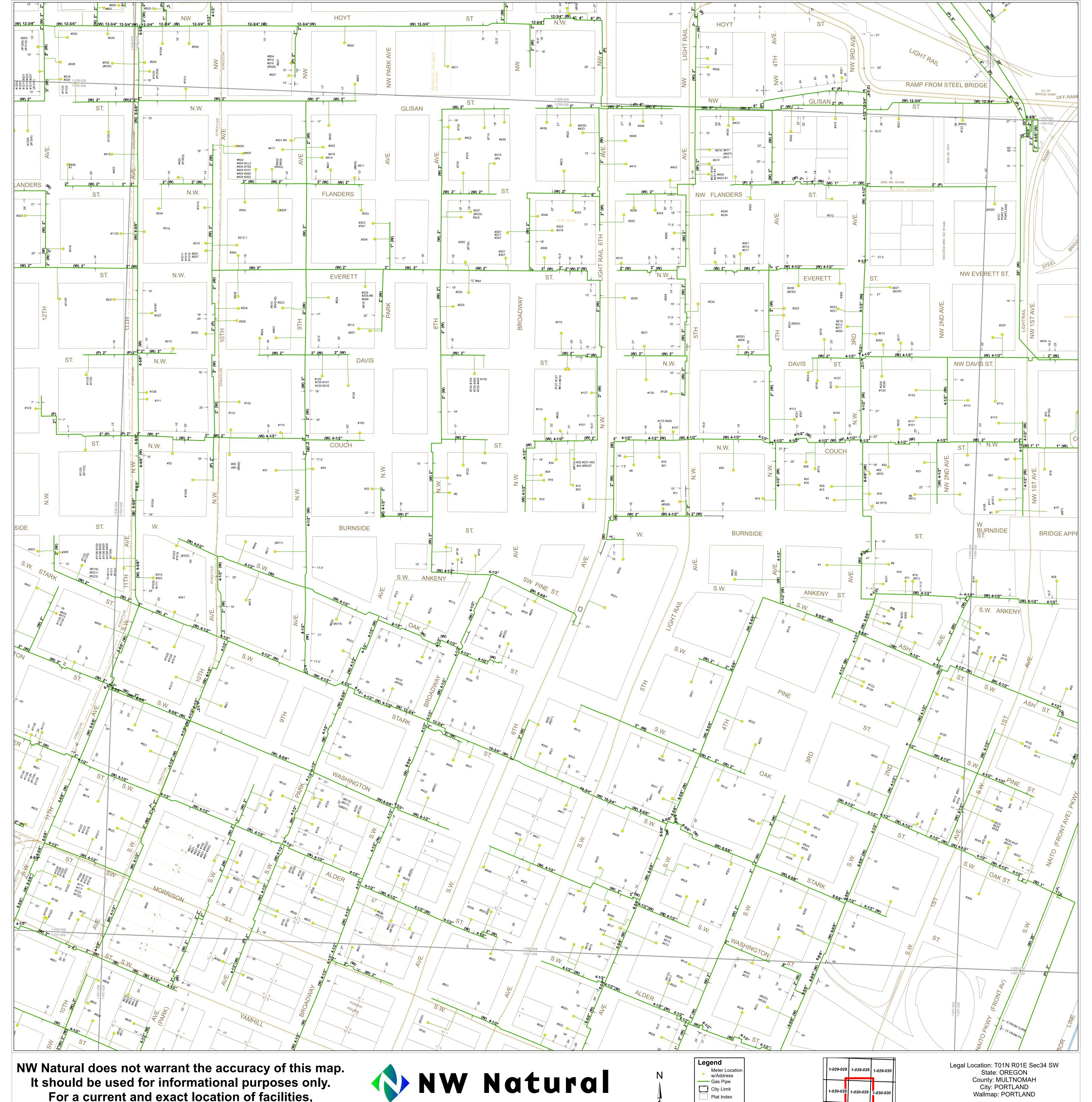
2002 Accessed September 6, 2019, from govinfo: <u>https://www.govinfo.gov/content/pkg/PLAW-107publ188/pdf/PLAW-107publ188.pdf</u>

U.S. Government Publishing Office

2012 Accessed September 6, 2019, from govinfo: https://www.govinfo.gov/app/details/USCODE-2012-title42/USCODE-2012-title42-chap6A-subchapXII-partD-sec300i-2/summary

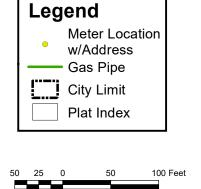


Appendix A. NW Natural Facility Maps

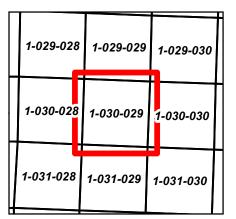


For a current and exact location of facilities, call your local utility locate center.

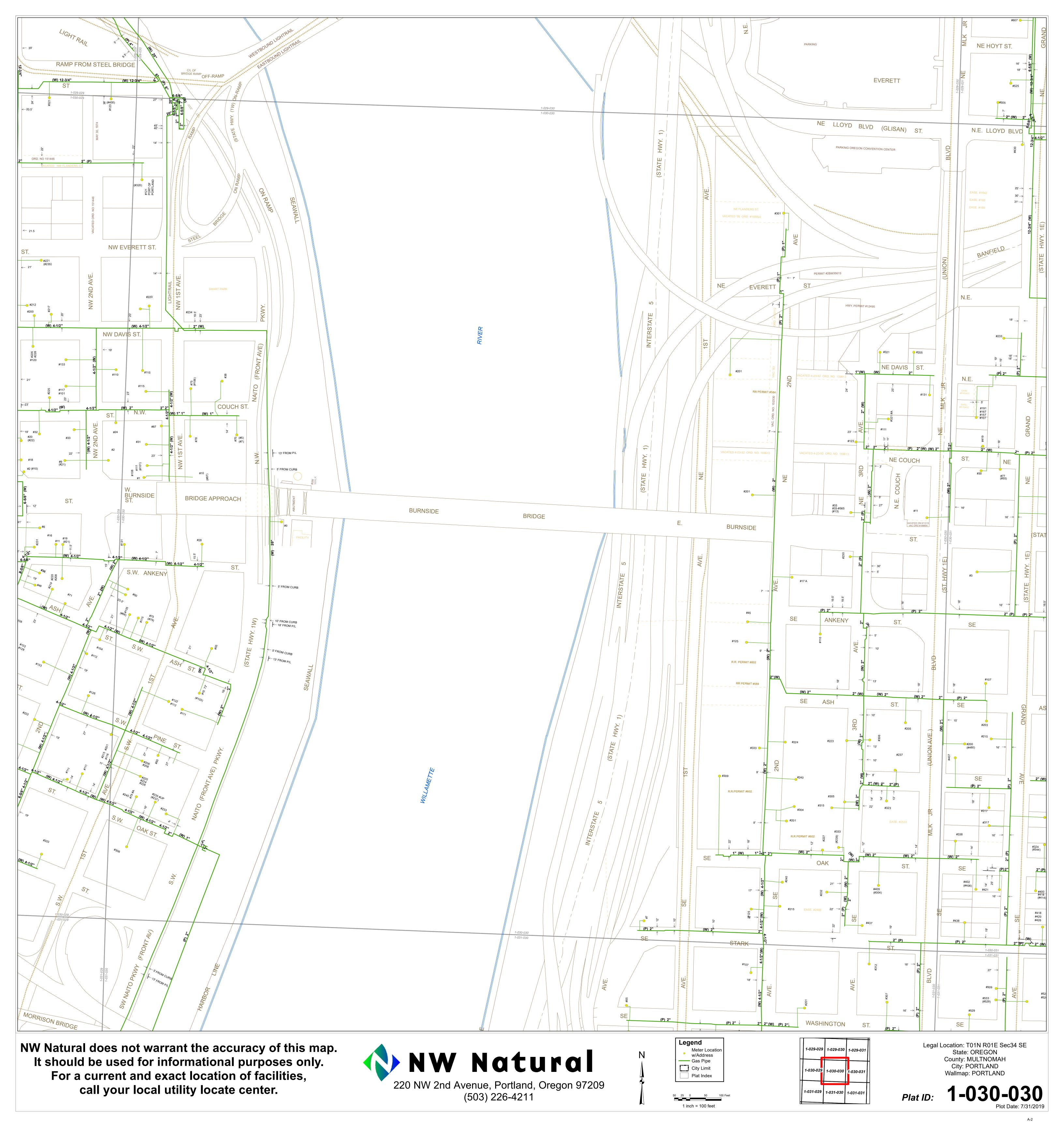


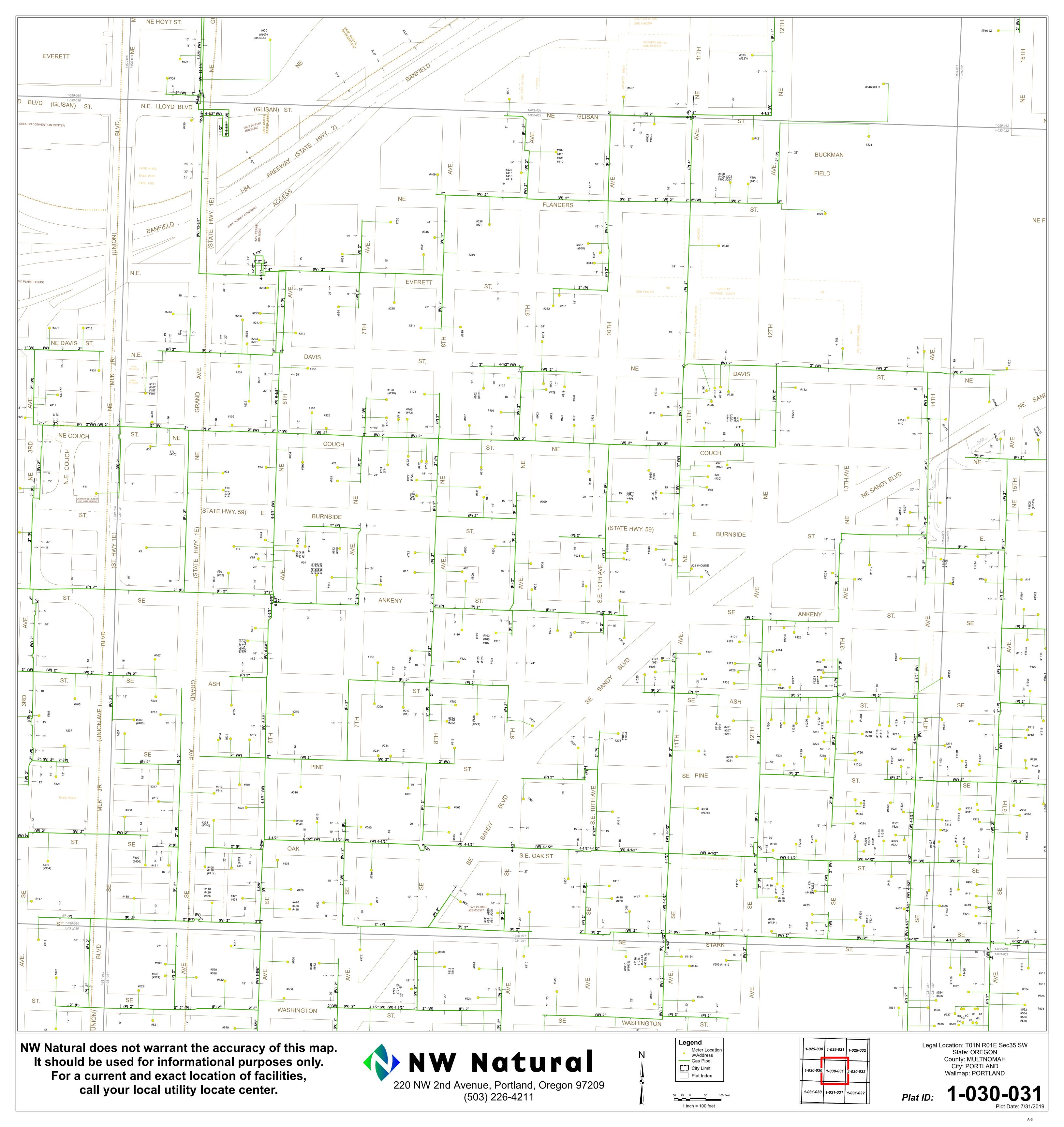


1 inch = 100 feet



1-030-029







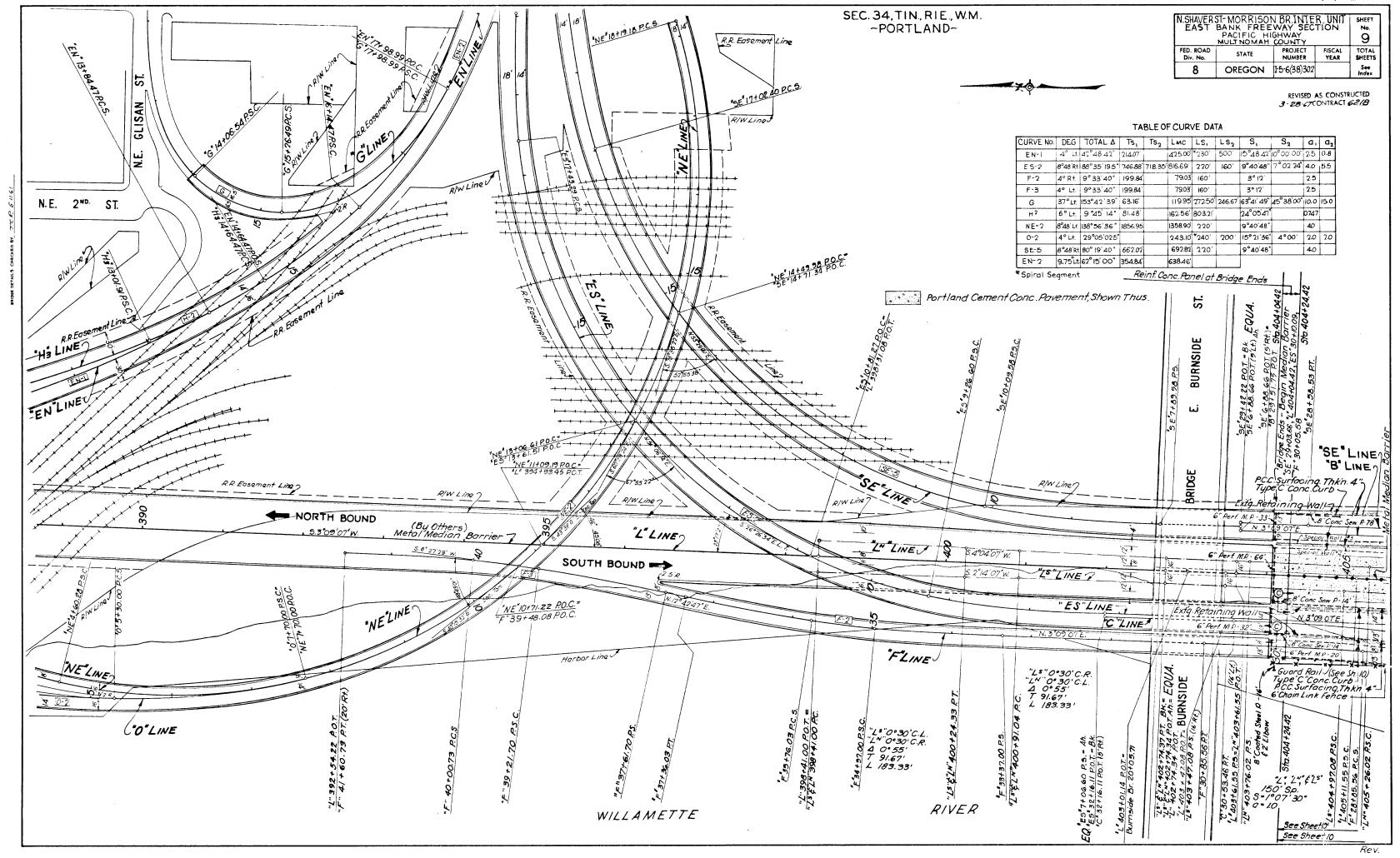
Appendix B. ODOT Facility Maps

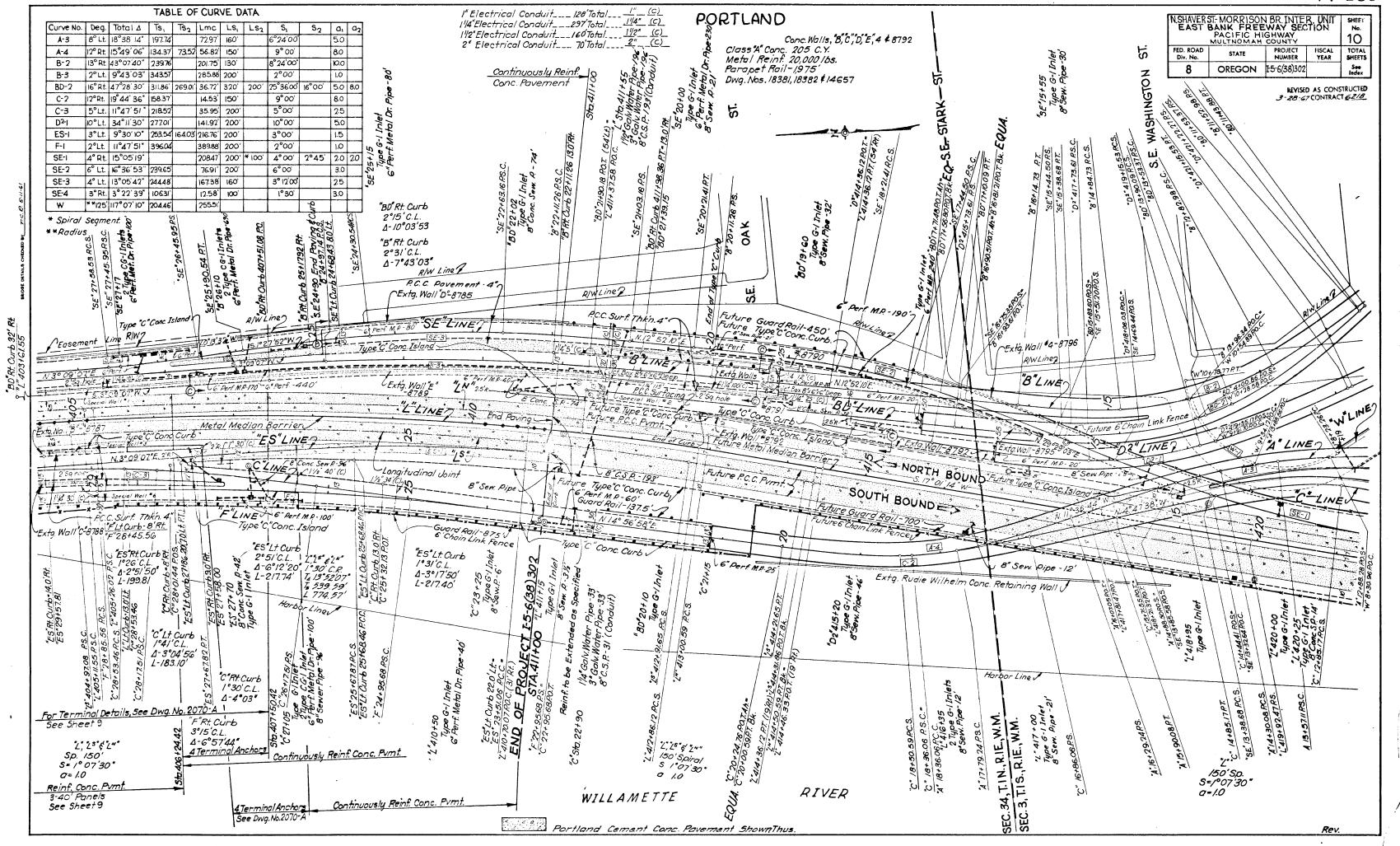
INDEX OF SHEETS 7V 286 DESCRIPTION STATE OF OREGON Title Sheet FISCAL YEAR ZAZBZC Typical Section OREGON 20,2E Bridge Panel Details, *Summary STATE HIGHWAY DEPARTMENT 3 Plan & Profile Revised 1-7-63 Drg. No. 2050 - Added 3A Plan (Interstate Ave.) FFUICID AS CONSTRUCTED 3-28-67 CONTRAC. 6218 4-10 Plans 104,108,100,100 Profile PLANS FOR PROPOSED PROJECT PAVING \$STRUCTURE 11 Plan 11A Profile N.Shaver St-Morrison Br. Inter. Unit East Bank Freeway Section 2070 P.C.C. Part. 2105-Inlets 2017-Miscellaneous Details 2088 ACTraffic Markers IR 22086-Conduit 2004 Guard Rail PACIFIC HIGHWAY 2106 Guide Posts MULTNOMAH COUNTY
DECEMBER, 1962 18381, 18382 Retaining Walls 2050-Driveways SKETCH MAP DEPARTMENT OF COMMERCE BUREAU OF PUBLIC ROADS

DATE

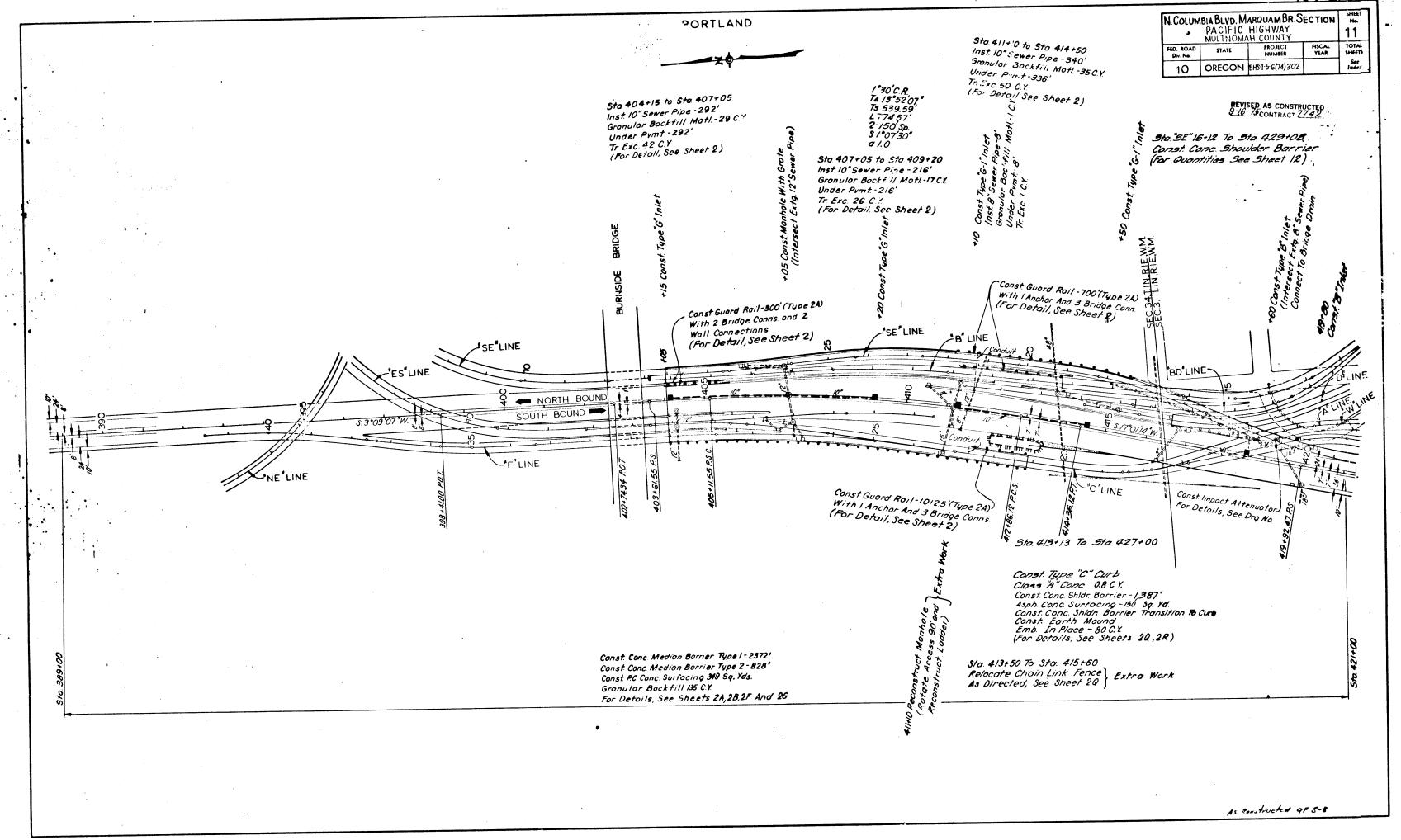
DIVISION ENGINEER

STATE HIGHWAY COMMISSION Glenn L. Jackson Chairman Kenneth N. Fridley Commissioner David B. Simpson Commissioner



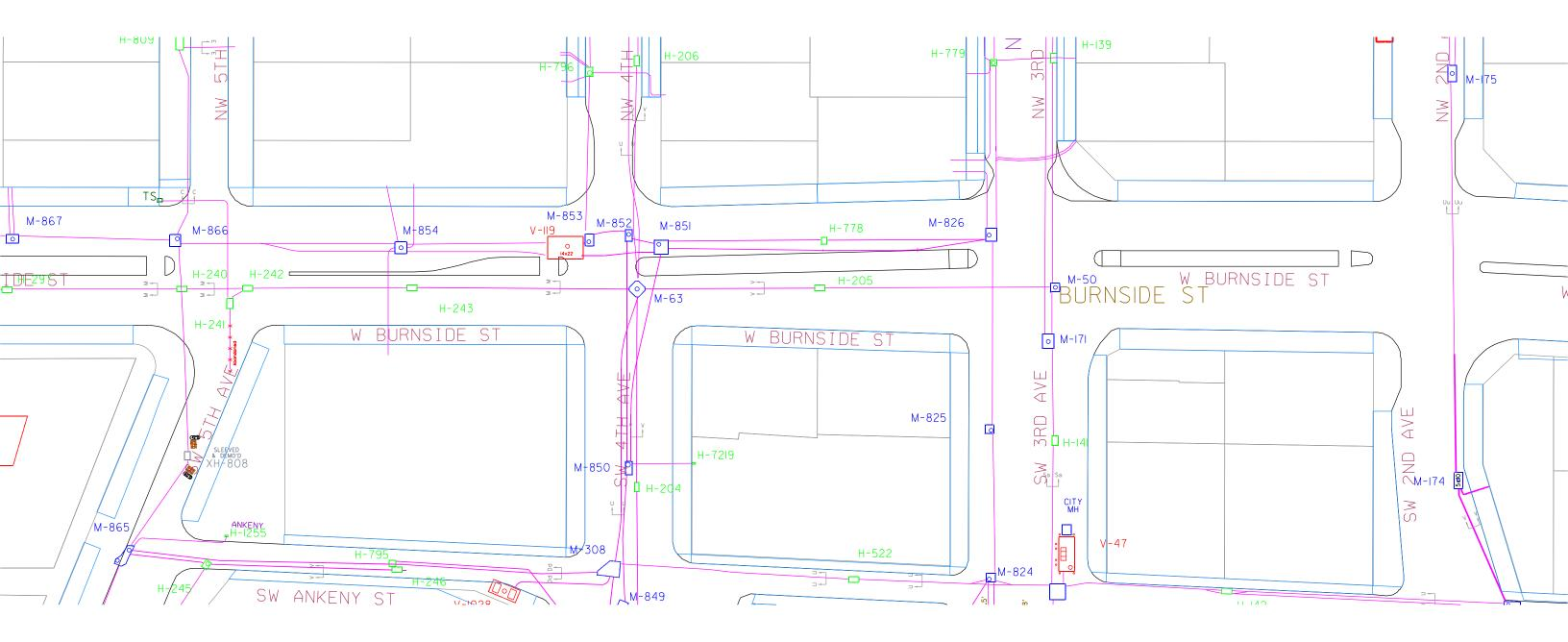


INDEX OF SHEETS		Overall Length of Project 5.69 Miles	N.COLUMBIA BLYD: MARQUAM BR. SECTION SHEET No. 1
SMET NO. DESCRIPTIO	STATE OF OREGON	•	MULTNOMAH COUNTY FED. ROAD DIV. No. STATE PROJECT FISCAL TOTAL SHEETS SHEETS
1 Title Sheet 7. Misc. Details		REVISED AS CONSTRUCTED 9:16:75 CONTRACT 7742	10 OREGON EHS-156/4/302 1001
24,28,20,25,25,26,24,23,23A Median Barrier Plans & Details 25,21,28,28,28A Concrete Shoulder Barrier, Plans & Details	STATE HIGHWAY DIVISION		SAFETY
2P Island Reconstruction Details 2Q.ZR Concrete Shoulder Barrier Plans & Details	PLANS FOR PROPOSED PROJECT		A Revised 11-22-72 Drgs. Added A Revised 3-23-73 Sheet 10A,10B,10C Added \$100
25 Pipe Data Sheet 27 Summary	GUARD RAIL, MED'AN BARRIER, SIGNING & ILLUN	VIINATION	Barrier Hood River, Too Lendleton
310 Incl Plan	1		months of the control
▲ OA.08.0C. 10 Plan & Profile Irrigation & Planting Plan 11-13 Plan	N. COLUMBIA BLVDMARQUAM BR	. SECTION	Baker (Corall Cattary (D) March (S) (D) (D) (D) (D) (D) (D) (D) (D) (D) (D
Dig Nos 27998-Temporary Protection & Direction OF Traffic	PACIFIC HIGHWAY	Waldro	100 (36) The control of the control
2502 Construction Identification Signs		Reedsp.crl North Bend &	Solver Color R E B C C Plants
2050A Midnholes	MULTNOMAH COUNTY	Coquille X	Cool Bay C Rosebury (97) (1) (1) (1) (1) (2) (2) (2) (2) (2) (2) (2) (2) (2) (2
2105 Concrete Inlets	301 APRIL, 1972	Gold Beach	Grants Ress (62) Catelon Cove Mediford In Social State
2/26A 2/26A 2/26B Metal Guard Rail	474)35	Brookings &	[99] Ashidad [71-(6)] [39]
23257)			
20047 Concrete Median & Shoulder Barriers	EH3	See BLVR	
22960-Concrete Slop e Paving 2077-Concrete Curbs	nillamette 3	The state of the s	J
28007) 16552 (Impact Attenuator	ORO TO THE TANK OF THE PARTY OF	ACC.	
8589-1) 28027-28042 Incl.		TO THANK T	NE.
18633A,18634H,i3639A, Signing	JG CTA.		5w 26 mm
7/333-2/356 Inci, 2508-28089 5/5255658	NN TO THE STATE OF	3	
5.152555658 5.9A, 5.11,512,515,516 28079-28087 Incl.	A MAKE A	W.7W	The second second
24596		*	CAPITOL MINY
↑ 28090-28093 Incl. Illumination	GROSOMS CO STADIUM		To Solem
14657 Δ 28599-Retaining Wall	STADIUM STADIUM		* \ \
·	training to the state of the st	,	
, v	PORTLAND	4	
St. September 1			State Provide
	300		Ontson A
	(1 <u>4</u>)		DE LUMBER TO B NIED
	45:1:56 70	*	
	E E E E E	•	Tom Edwards STATE HIGHWAY ENGINEER
CONVERMINEED	LECT 450		FredB Klaboe deputy state highway engineer
- 10 VAT	20JA66		
	L PETA.	STATE HIGHWAY COMMISSION Glenn Ladackson Chairman	DEPARTMENT OF TRANSPORTATION FEDERAL HIGHWAY ADMINISTRATION
		Fred W. Hill Commissioner Thacdeus B. Bruno Commissioner	APPROVED:
	END OF PROVAGE	. Hadded y d. pronto commissioner	DISTRICT ENGINEES DATE
			24



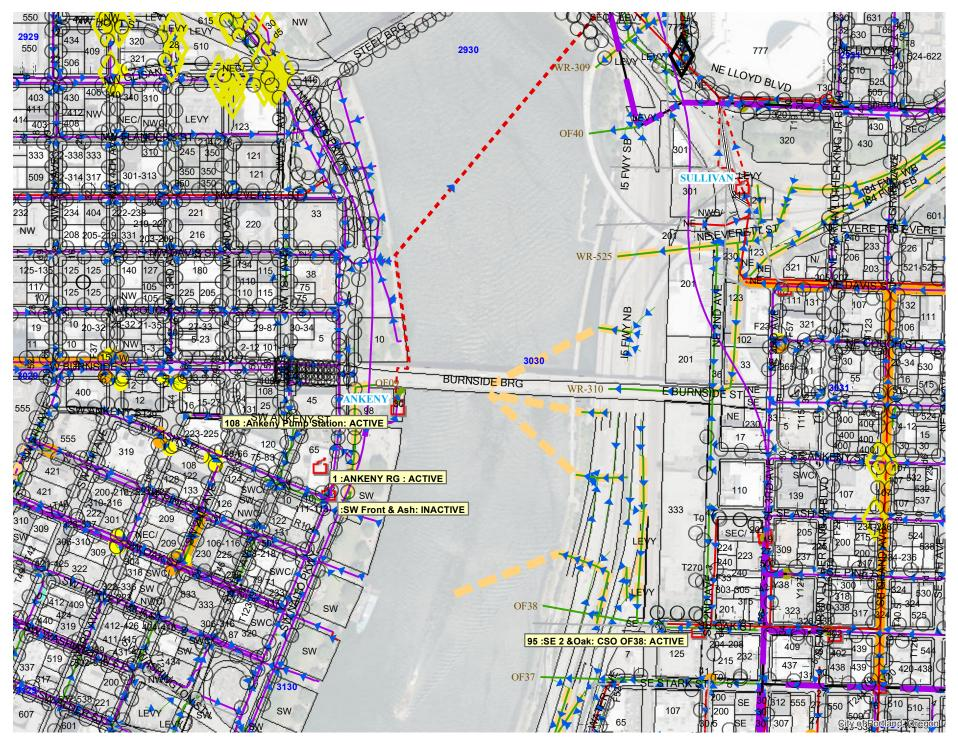


Appendix C. PGE Facility Maps





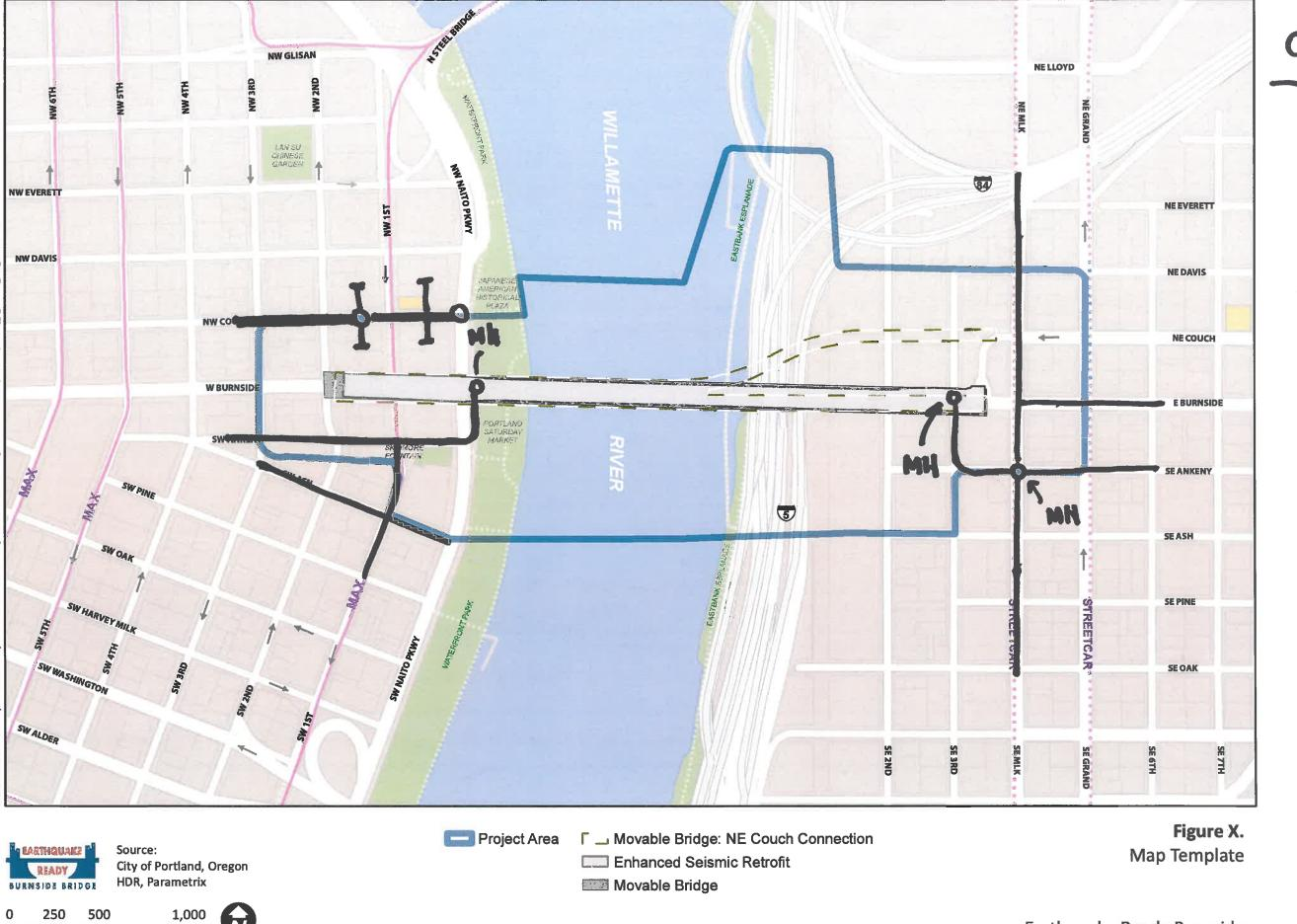
Appendix D. City of Portland Facility Maps

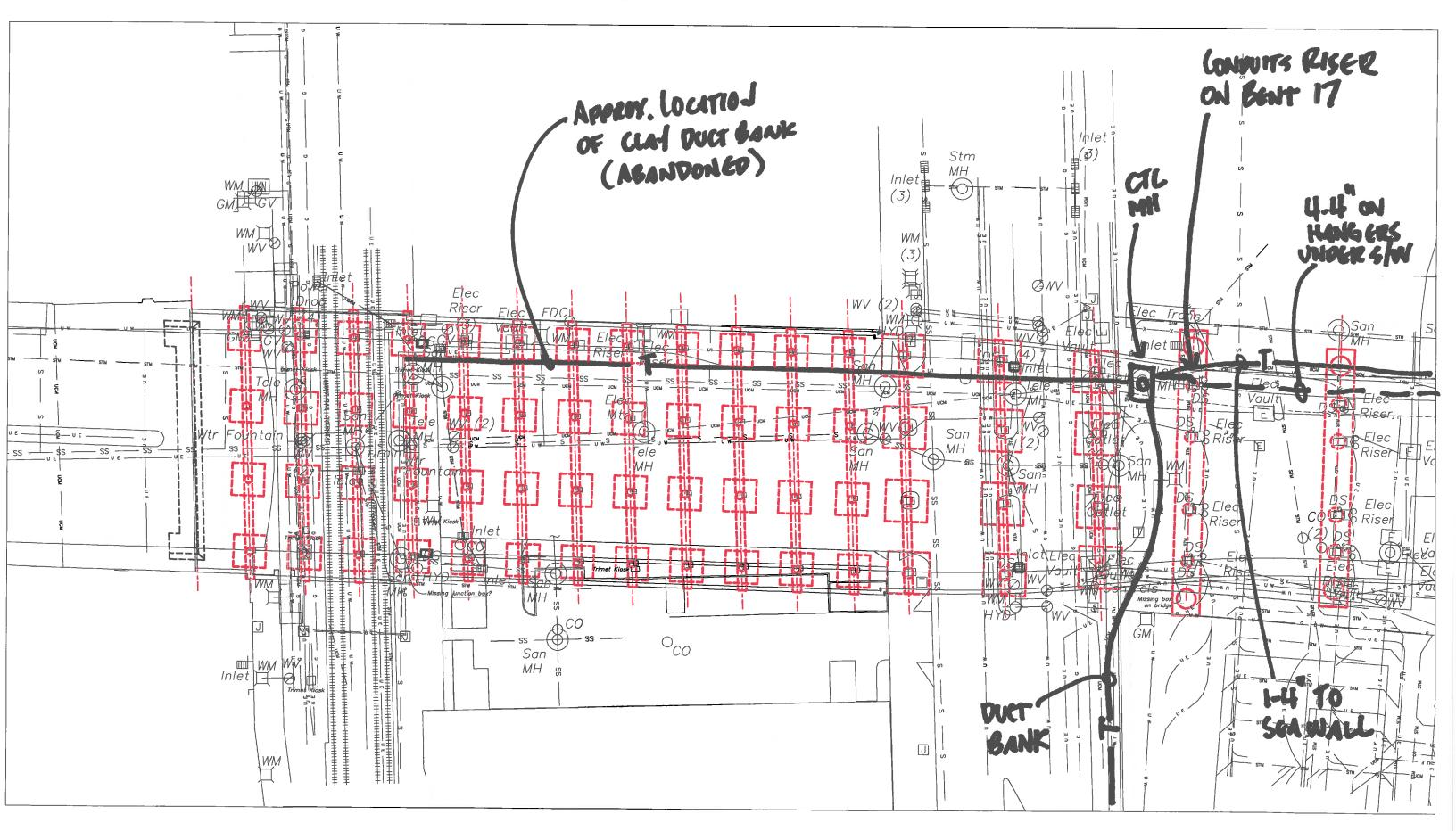


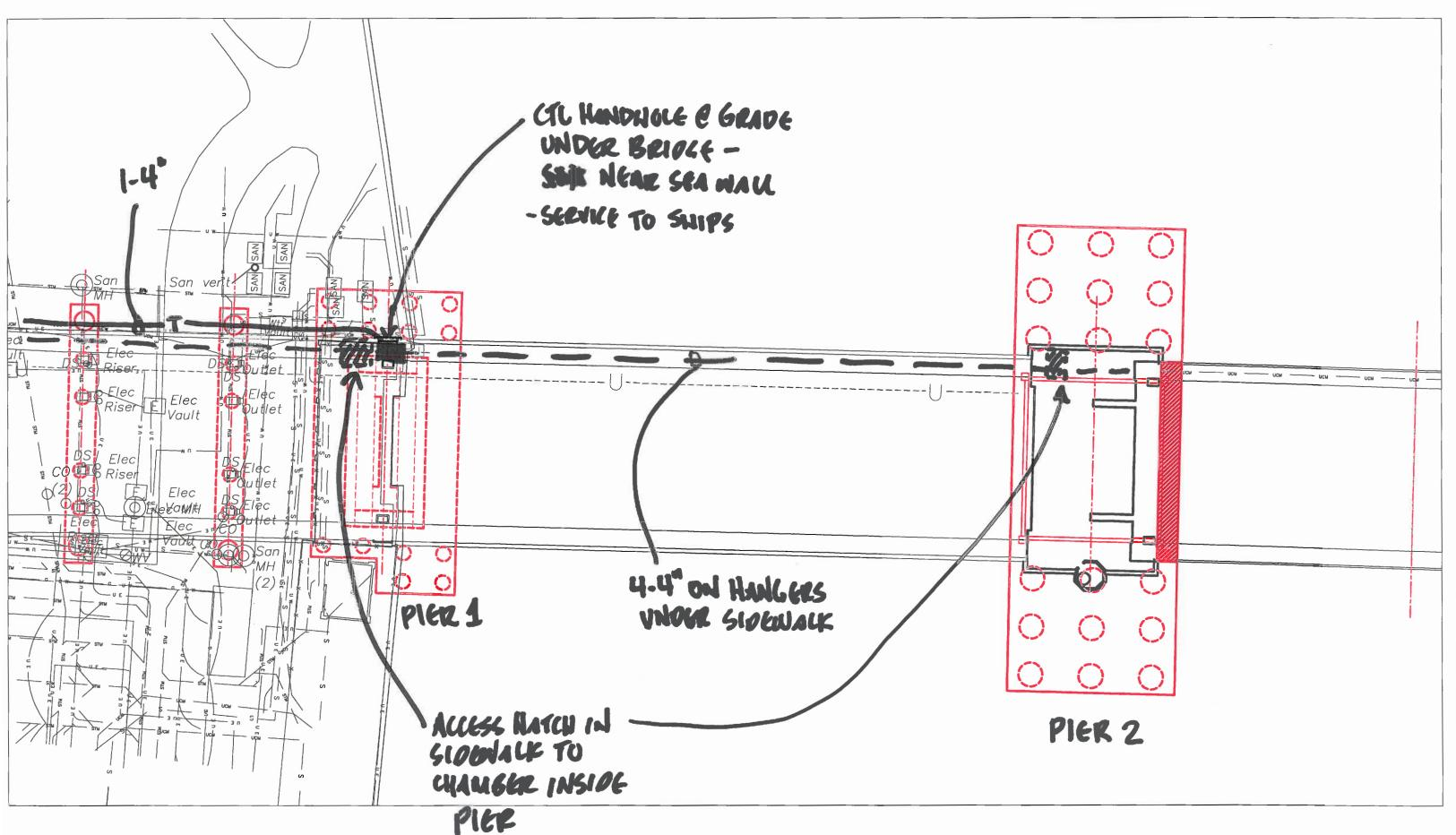


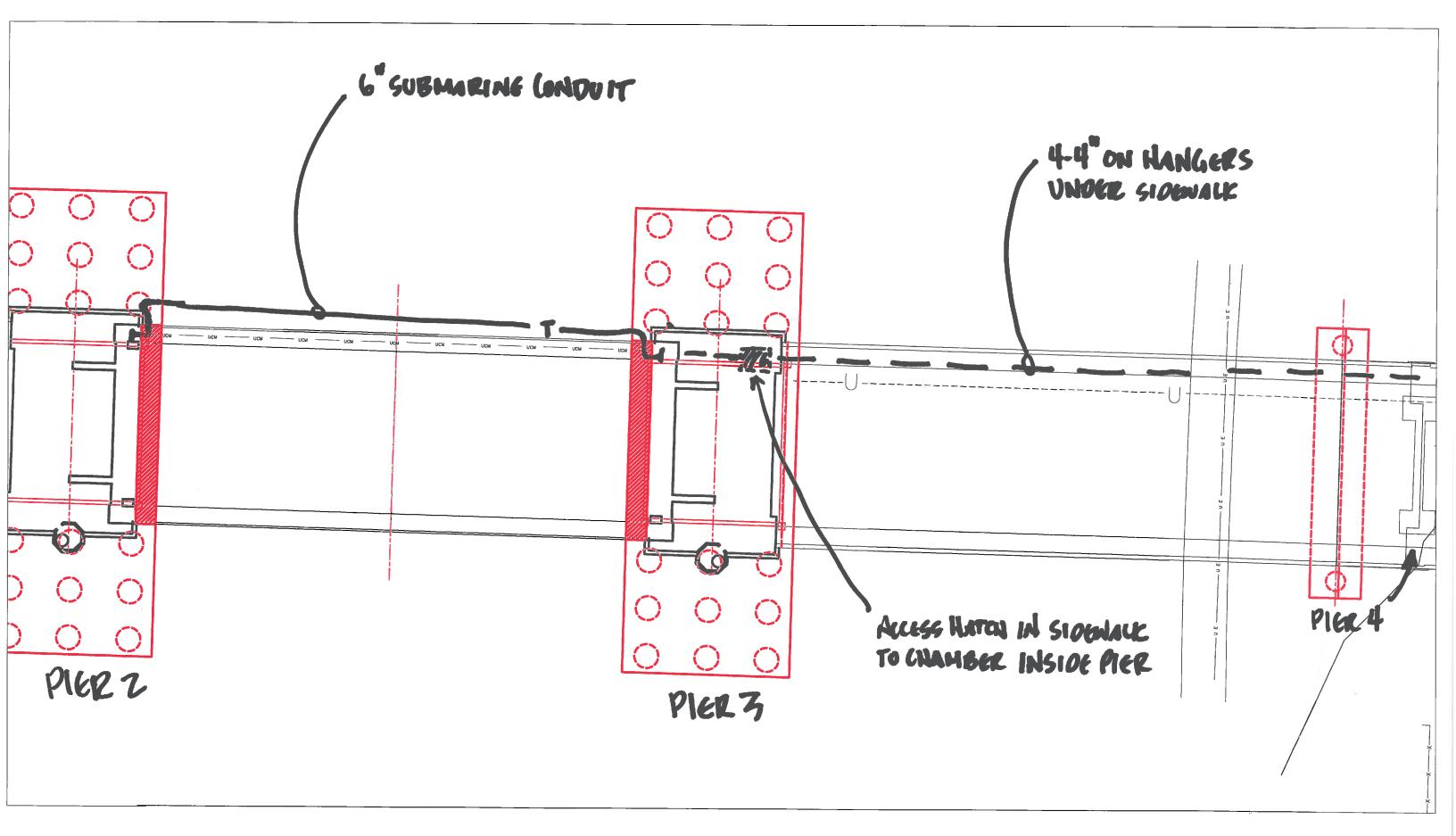
Appendix E. CenturyLink Local Facility Maps

वर शहाम

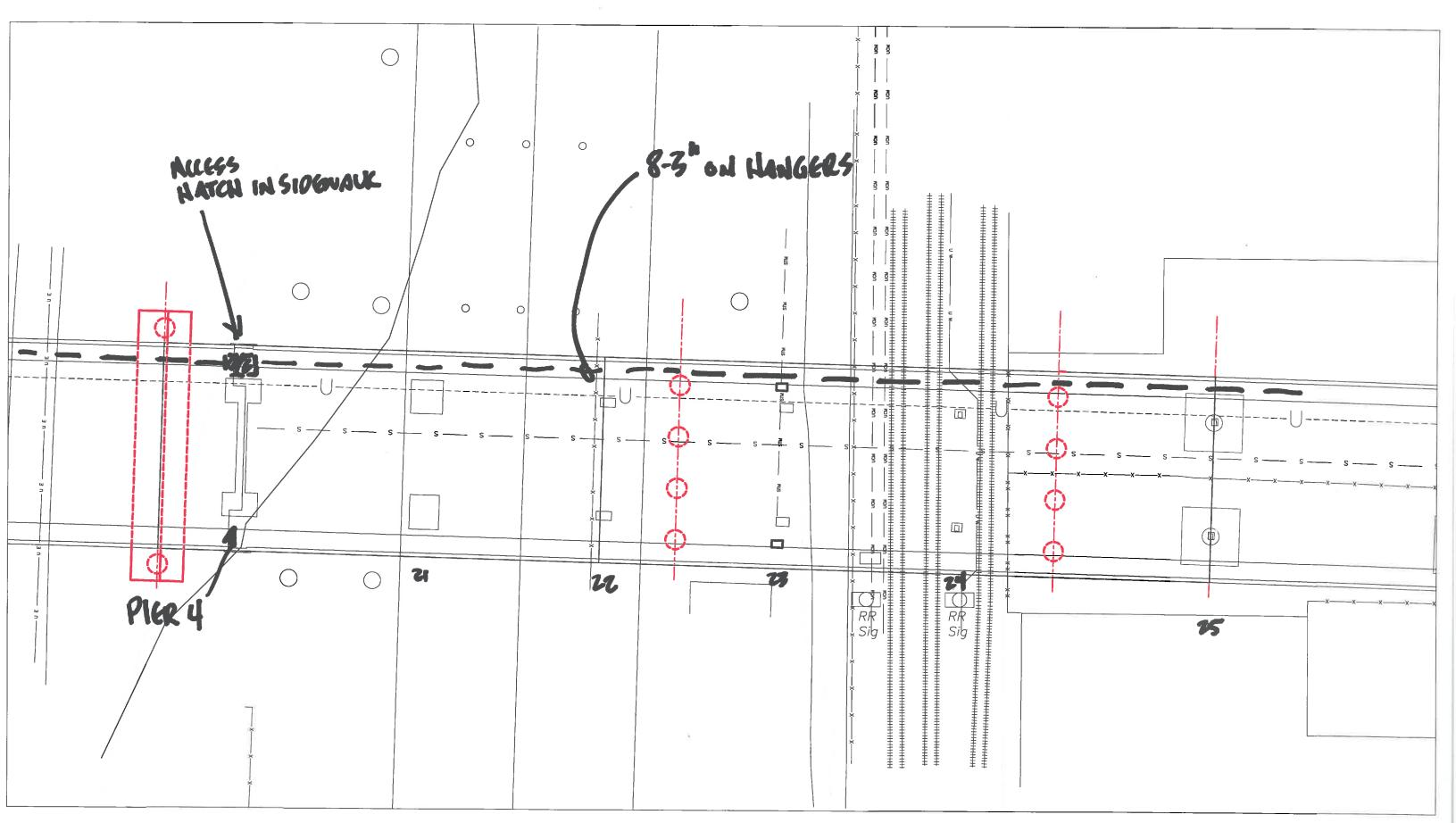








ar 4/15/19



a 9/13/19

